

July 27, 2022

Mr. Steven D. Wintheiser
TDEC – Division of Solid Waste Management
Division of Solid Waste Management
1421 Hampshire Drive
Columbia, TN 38401

RE:

Trinity Business Group, LLC Solid Waste Processing Permit Application

For Construction & Demolition MRF

Dear Mr. Wintheiser:

On behalf of Trinity Business Group LLC, Barge Design Solutions (Barge) is submitting this application for a Solid Waste Processing (SWP) permit for the processing of construction & demolition waste for recyclables and metal recovery at Star Hill Eco-Park in Columbia, Tennessee.

If you have any questions concerning this proposal, please call me at 61-252-4481

Sincerely,

Jason-Repsher, PG

Barge Design Solutions, Inc.

Barge Project # 3712220



TENNESSEE DEPARTMENT OF ENVIRONMENT AND CONSERVATION DIVISION OF SOLID WASTE MANAGEMENT

312 Rosa L. Parks Avenue, 14th Floor Nashville, TN 37243

SOLID WASTE APPLICATION FILING/PROCESSING FEE

Facility Information			Permittee Information				
TBG C&D MATERIAL RECOVERY PROCESSING FACILITY		TRINITY BUSINESS GROUP (TBG)					
Full Legal Name of Facility			Permittee (Name/Legal Entity)				
5800 ONE PERKINS DR. SUITE 6A			5800 ONE PERKINS DR. SUITE 6A				
Mailing Address			Mailing Address				
BATON ROUGE, LA 708	08		BATON ROUGE, LA 70808				
City, State, Zip Code		41.4	City,	State	e, Zip C	Code	
			(22	5)766	6-144	3	
			<u>(225)766-1443</u> Telephone Number of Permittee				
Physical Location/Directi	ions to Facility		Type Facility and Fee Due:				
30 A 30 P 30 A 30 A 30 A 30 A 30 A 30 A							
COLUMBIA, TN 38402	2262 MONSANTO RD. COLUMBIA, TN 38402				New D	isposal Facility*	
				1		Class I	4 000
				100		lydrogeology\$ Construction Plan Review	4,000 6,000
						Class III	
						3,000	
					Major I	Modification	2,000
					Proces	ssing Facility	1,000
					Transf	er of Ownership	1,000
					Transf	er Station	500
			*Incl	udes	Latera	l Expansions	
5. Total Site Acres (If Disposal Operation):			6.	Amo	unt of	Fee Enclosed:	
N/A				\$ 1	,000		
7. Total Acres In Landfill F	ootprint:	***	8.	Туре	and S	Size Facility If Processing Fa	acility:
N/A	N/A			2,50	00 TO	NS/DAY	
		s document and all attachme					
supervision in accorda	ance with a sys tted Based or	tem designed to assure that my inquiry of the person or	qualiti	ed pe	ersonn ho mai	el properly gathered and event	/aluated
directly responsible for	r gathering the	information, the information :	submit	tted is	s, to th	e best of my knowledge an	d belief,
		I am aware that there are s					
including the possibility of fine and imprisonment. As specified in Tennessee Code An 702(a)(4), this declaration is made under penalty of perjury.			Code Affinolated Section	39-10-			
					L	4/	
Plint or Type Name				Λ.	100 M	Title	_
			1	1		15 700-	
Signature					8	Date	
FISCAL SERVICES USE ONLY BELOW THIS LINE					D FAC	ILITY ID NUMBER:	
CD Number Dat	te Received	Amount	R	eceip [.]	t #	Comments	
						100	

INSTRUCTIONS FOR APPLICATION FILING/PROCESSING FEE

- 1. Enter full name of facility, mailing address, and zip code.
- 2. Enter the permittee's name (person/legal entity to whom permit will be issued), mailing address, zip code, and telephone number complete with area code in this block.
- 3. Enter the physical location with directions to the proposed facility (not a post office box or mailing address) in this space.
- 4. Mark the appropriate checkbox to indicate if the application is for a disposal facility, a processing facility, a transfer facility, a major modification, or a transfer of ownership for an existing facility. If the application is for a disposal operation, also mark the appropriate checkbox to indicate the classification of the facility being proposed. For class I and class II facilities, indicate whether the payment is being made for the hydrogeologic report (\$4000.00) or the construction plan review (\$6,000.00). Transfers of ownership apply to all facility types.
- 5. If this facility is a landfill (any class), enter the number of total permitted site acres, regardless of whether the entire site will be a part of the operational area.
- 6. Enter the amount of the fee you are enclosing. The correct amount can be determined by referring to item (4) of the form. To the right of the facility type is the amount of the fee due for that type of application (example: a Class III disposal facility has a \$3,000.00 fee).
- 7. Enter the total area in the landfill footprint here, if applicable.
- 8. If application is for a processing facility, enter the type and size (example: incinerator--25 tons/day capacity).
- 9. The owner or an authorized officer of the company must print their name and title before signing and dating the certification.

Note:

Make checks payable to State of Tennessee, Division of Solid Waste Management.

Mail check and the completed form to: State of Tennessee, Department of Environment and Conservation, Division of Fiscal Services – Fee Section – SWM, 312 Rosa L. Parks Avenue, 10th Floor, Nashville, TN 37243.

"TIMELY ACTION" TIMING STARTS WITH THE RECEIPT OF YOUR CHECK AND THE COMPLETED FORM IN THE CENTRAL OFFICE AND THE RECEIPT OF ALL NECESSARY MATERIALS FOR THE REVIEW IN THE FIELD OFFICE.



TBG C&D Material Recovery Processing Facility

Permit By Rule Notification Package

2262 Monsanto Road Columbia, TN 38401

Prepared For: Trinity Business Group (TBG)

PREPARED BY



615 3rd Avenue South, Suite 700 Nashville, TN 37210 BARGE # 37122-20



CONTENTS

EXECUTIVE SUMMARY	2	
1.0 INTRODUCTION	2	
2.0 Permit By Rule Criteria	3	
3.0 Equipment and Processing Description	9	
APPENDICES		
APPENDIX 1 - Permit By Rule Notification	10	
APPENDIX 2 - USGS Topographic Map		
APPENDIX 3 - Facility Layout1		
APPENDIX 4 - Wetland Mapping22		
APPENDIX 5 - FEMA Floodplain Map24		
APPENDIX 6 - Endangered Species Information		
APPENDIX 7 - Financial Assurance 4		



EXECUTIVE SUMMARY

1.0 INTRODUCTION

Barge Design Solutions, for Trinity Business Group (TBG), LLC is submitting this application for a Solid Waste Processing (SWP) permit for the processing of construction and demolition (C&D) waste for recyclables and metal recovery at Star Hill Eco-Park in Columbia, Tennessee. The site is located at 2262 Monsanto Road at the former Monsanto facility being converted into the Star Hill Eco Park.

TBG is committed to environmentally sound practices involving the processing of solid waste. This document provides a narrative of the TBG operations in conjunction with a new Permit-By-Rule Notification and topographic location map presented in Appendices 1 and 2 respectively.

The purpose of this process facility is to process, sort and shred (via mechanical separation) the incoming construction and demolition (C&D) waste to recover recyclable products such as metal, cardboard, drywall, and clean fill. The residual materials will be transported to fully permitted Class III landfill in the local area approved to accept the material. A complete layout of the proposed facility is provided in Appendix 3.

The facility will utilize an open-air sorting area that will allow processing operations while the proposed building is being constructed. The materials sorted in this area will be limited to bulky materials to prevent wind dispersal of litter and other loose, unconfined wastes.

The existing site consists of a vegetated area adjacent to the former Monsanto corporation plant area. The overall site previously performed activities to mine and process phosphorous for outshipment via the on-site railroad.

The facility will be operated with trained personnel and clearly posted signs for entry locations, hours of operation and contact information. Personnel will be equipped with communication devices to maintain traffic control, facility security and immediate access to emergency personnel if needed. All records required by this Permit by Rule will be kept in order at the site.

The following narrative sections have been correlated to the Tennessee Department of Environment and Conservation – Division of Solid Waste Management regulations for ease of reference.



2.0 PERMIT BY RULE CRITERIA

- (a) All permit by rule facilities shall keep any records that are required by these rules and a copy of its permit by rule authorization at the facility or at another location approved by the Department. Notwithstanding any other provision of this rule, except for subparagraph (1)(c) of this rule, and provided they are not excluded pursuant to part (1)(b)3 of this rule, the following classes of activities shall be deemed to have a permit by rule if the conditions listed are met:
- i) The operator complies with the notification requirement of subparagraph (b) of this paragraph;
- ii) The facility is constructed, operated, maintained, and closed in such a manner as to minimize:
- I) The propagation, harborage, or attraction of flies, rodents, or other disease vectors;

Recyclable loads will be separated, and most will be recycled either on site or given to other sources. Non-recyclable material on such loads will be placed in another container and taken to solid waste. The waste will be handled in a timely manner as it enters the facility it will be dumped onto the concrete / asphalt tipping floor and processed.

While there is no anticipated opportunity for the propagation, harborage, or attraction of flies, rodents or other disease vectors, pest control is available and being utilized at the facility.

This SWP will process non-hazardous materials for recycling from primarily delivery walking floor trailers, front-load collection trucks and roll-off containers on pads specifically designed to accept and allow for processing and transfer of the materials. Recycled products that are recovered from the process will also be stored under cover or on concrete pads and in containers designed for recycled material storage and eventually transferred for beneficial reuse. Disposal of residual materials will be loaded via truck to approved Class III landfills in the local area.

II) The potential for explosions or uncontrolled fires;

Solid waste loads are to be dumped onto the concrete / asphalt tipping floor for inspection for any non-compliant materials. Any hazards identified will be immediately conveyed to the Site Manager. Non-compliant waste will remain untouched and all personnel evacuated from the immediate area if necessary, until the material has been cleared for transport and disposal or has been removed from the facility for proper characterization and disposal. In case of a fire the Columbia Fire Department will be contacted immediately by calling 911. The facility will not accept any type of explosive materials. Fire prevention and protection are being practiced and all fire extinguisher points are clearly visible and up to date.

Additional procedures will be developed to respond to accidental fires at this facility with training of site staff. Fire extinguishers will be strategically placed throughout the facility and personnel will be trained in the use of this equipment. Should a load of solid waste be received at this facility that is burning, smoking or at a temperature that will potentially cause a fire, it will be removed from inside the structure if possible, to a designated area outside the building where it will be easier to contain, control and to extinguish.



The site grounds will be maintained on a regular basis to prevent accumulation of vegetation. No Procedures have been developed that address accidental fires in section xvi of this document.

III) The potential for releases of solid wastes or solid waste constituents to the environment except in a manner authorized by state and local air pollution control, water pollution control, and/or waste management agencies;

A TMSP (Tennessee Multi-Sector Permit) will be submitted for the facility once building construction commences. TMSP permitting for the site will require the site runoff to be monitored annually for COD and TSS and to verify compliance with requirements with quarterly visual inspections to document observations on any visible signs of pollution. The proposed layout will direct stormwater to a pond to the northeast of the main facility through stormwater control structures and will have designated outfalls at the exit of the pond structure.

Surface and groundwater will be protected by handling and processing all waste inside the process building with all inbound and outbound materials in appropriate containers. Compliance with all state and local surface water regulations will be strictly adhered to. Any necessary sewer industrial discharge permits will also be obtained.

All facility traffic will be on asphalt or compacted gravel surfaces to be maintained by typical street sweeping methods. Sufficient water will be used on these surfaces to avoid dust as needed. All equipment will be cleaned and maintained to minimize emissions and to reduce tracking. Traffic will be limited to licensed waste haulers that will follow strict traffic flow procedures.

Air pollution concerns resulting from exhaust (particularly diesel) mobile equipment such as trucks and loaders, driving on unpaved or dusty surfaces, and cleanup operations such as street sweeping will be addressed with industry accepted measures.

The following measures will be implemented to minimize the impact of potential air pollution at the site.

- Paved traffic carrying surfaces to and from the processing area
- Paved surfaces and tipping floor will be kept clean
- Street sweeping operations will use sufficient water to avoid dust. Water will be used only as necessary.
- Equipment engines will receive regular maintenance including tune-ups to minimize emissions.
- Truck bodies and tires will be cleaned as necessary to reduce tracking onto streets.

IV) The potential for harm to the public through unauthorized or uncontrolled access;

The site will have trained staff on site during operating hours and will control unauthorized access to the facility. Facility staff will monitor the facility for security purposes during operations. In addition, the property fence will be enhanced with limited and controlled access via gates during operational hours. All access gates will be locked when no facility or security personnel are on the site. Additionally, the facility will not be open to the public.



iii) The facility has an artificial or natural barrier which completely surrounds the facility and a means to control entry, at all times, through the gate or other entrances to the facility;

All vehicles entering the facility will access the site through the entrance at Monsanto Road. The existing gates, terrain, and vegetation will be utilized to restrict unauthorized access to the facility. The facility is fenced with a gate system at the existing entrance and the proposed exit point. The entire north and west sides of the facility contain a stream and river system which provides an excellent natural access barrier as do the dense existing trees and steep grades. The facility will have additional fencing and gates installed at the main and secondary access points to the site and along the access road to the facility. Gates will be closed and locked when no facility personnel are present at the site.

iv) The facility, if open to the public, has clearly visible and legible signs at the points of public access which indicate the hours of operation, the general types of waste materials that either will or will not be accepted, emergency telephone numbers, schedule of charges (if applicable), and other necessary information;

The facility will not be open to the public.

v) Trained personnel are always present during operating hours to operate the facility;

Trained staff will be on-site during all operating hours for the facility. These employees are trained to comply with all regulations concerning the operation of this facility. Documentation of training will be kept on-site and in the main personnel files.

vi) The facility has adequate sanitary facilities, emergency communications (e.g., telephone), and shelter available for personnel;

The processing facility will have several restrooms and breakrooms available for staff use. Each employee is equipped with a cellular telephone or two-way radio(s) capable of summoning emergency assistance on-site.

vii) The facility's access road(s) and parking area(s) are constructed so as to be accessible in all weather conditions;

The facility has been designed with all-weather access for the site via paved surfaces with sufficient parking for site personnel, truck and container staging and overall site access. Paving consisting of asphalt and compacted gravel as noted on the facility layout plan have been designed to handle the truck traffic anticipated at the facility.

viii) Except for composting facilities utilizing landscaping and land clearing wastes only, all waste handling (including loading and unloading) at the facility is conducted on paved surfaces;

All loading or unloading of materials will occur within buildings specifically designed for solid waste processing and recovery and on paved surfaces as required. All waste handling will be on a concrete surface within the building. The proposed facility plan includes asphalt and gravel which



covers a large amount of the facility as noted in the plans provided in Appendix 3.

ix) There is no storage of solid wastes at the facility except in the containers, bins, lined pits or on paved surfaces, designated for such storage;

There will not be storage of solid wastes at the facility except in the containers, bins, lined pits or on paved surfaces, under cover, that are designated for such storage. Waste will be received and placed on the tipping floor for process and placement in either the material recovery process lines to recycled and used in applicable areas, run through the mechanical shredding and metal recovery equipment. All recovered materials will be stored within a building or in appropriate containers and paved storage areas.

x) Except for incinerators or energy recovery units, there is no burning of solid wastes at the facility;

No burning of solid wastes will occur at the facility.

xi) There is no scavenging of solid wastes at the facility and any salvaging is conducted at safe, designated areas and times;

Scavenging will not be allowed at the facility. Salvaging activities will be prevented after hours by the locked gate as well as the physical/natural barriers and perimeter fencing. Recycling and recovery efforts along with recovered material storage will be conducted within the buildings or stored in appropriate containers.

xii) Wind dispersal of solid wastes at or from the facility is adequately controlled, including the daily collection and proper disposal of windblown litter and other loose, unconfined solid wastes;

Blowing litter is not normally associated with Class III materials. Wind dispersal of solid waste will be controlled at this facility by site personnel regularly performing litter patrols to collect litter on site, around the perimeter of the site, and at the entrance into the site.

- xiii) All liquids which either drain from solid wastes or are created by washdown of equipment at the facility go to either:
 - I) A wastewater treatment facility permitted to receive such wastewaters under T.C.A. §§ 69-3-101 et seg. (Tennessee Water Quality Control Act, or
 - II) Other methods approved by the Commissioner.

Any liquid generated from the processing of the materials for recycling and recovery will be collected and managed separate from stormwater should constituents of concern from the to be acquired TMSP permit indicate an issue with discharge. Should treatment be necessary the water will be pumped and hauled to the local POTW or disposed of through the City of Columbia sewer system under an industrial discharge permit or treated on site under NPDES permit TN0001538.



- xiv) The facility receives no special wastes unless:
 - I) Such receipt has been specifically approved in writing by the Department, and
 - II) Special procedures and/or equipment are utilized to adequately confine and segregate the special wastes;

No special wastes are anticipated to be received at the material recovery processing facility. Should a material source be designated by the Tennessee Department of Environment and Conservation as a special waste then all appropriate approvals shall be obtained prior to acceptance of the material at the designated facility. Such material would be handled as defined by that approval and confined from other operations as required.

xv) The operator can demonstrate, at the request of the Commissioner, that alternative arrangements (e.g., contracts with other facilities) for the proper processing or disposal of the solid wastes his facility handles are available in the event his facility cannot operate;

The owner will have arrangements with other approved facilities to address any materials unable to be recovered or recycled by the facility as necessary and appropriate financial assurance on file with TDEC to allow proper cleanup of the site should activities cease.

xvi) The facility has properly maintained and located fire suppression equipment (e.g., fire extinguishers, water hoses) continuously available in sufficient quantities to control accidental fires that may occur;

Procedures have been developed to respond to accidental fires at the facility. The following paragraphs detail the equipment available for firefighting and the procedures developed for response to accidental fires and or potential explosions.

FIRE SUPPRESION EQUIPMENT

Fire extinguishers are located on each piece of heavy equipment and throughout the facility at locations and frequencies compliant with OSHA requirements for fire safety. The fire extinguishers will be properly maintained and recharged as necessary. Processing facility personnel will be properly trained in the use of the fire extinguishers.

Additional fire suppression controls as required by Maury County code will be installed at the facility.

FIRE RESPONSE PROCEDURES

In the case of a fire, the fire department will be notified via 911 and will subsequently be dispatched to the site. The nearest fire station to the site is the Columbia Fire & Rescue Station No. 2 at 711 Lion Parkway., which is approximately 4.5 miles from the site.

xvii)All waste residues resulting from processing activities at the facility are managed in accordance with this Chapter or Chapter 0400-12-01 (Hazardous Waste Management), whichever is applicable, and/or with any other applicable state or federal regulations governing waste management:

No hazardous waste will be accepted at the facility. Should suspect waste be noted during waste inspections the load will be refused and diverted to an appropriate disposal facility. If incidental



hazardous waste be noted and it is already on the tipping floor the load will be separated from the non-hazardous waste and stored in an appropriate container to await characterization and final disposition by the generator of the material. The facility has ample storage areas to allow for this process.

xviii) The facility is finally closed by removal of all solid wastes and solid waste residues for proper disposal. The operator must notify the Division Director in writing of his completion of closure of the facility. Such notification must include a certification by the operator that the facility has been closed by removal of all the solid waste and residues. Within 21 days of the receipt of such notice the Division Director shall inspect the facility to verify that closure has been completed. Within 10 days of such verification, the Commissioner shall approve the closure in writing to the operator. Closure shall not be considered final and complete until such approval has been made.

Should the facility close, the owner shall remove all materials from the site for either reclamation or disposal to appropriate permitted facilities as required by this paragraph. The facility concrete floor will be cleaned, and all fluid will be handled with appropriate or approved methods of disposal. All notifications shall also be filed with the Division Director in a timely manner.

xix) New solid waste processing facilities shall not be located in wetlands, unless the owner or operator makes the applicable demonstrations to the Commissioner as referenced at subparagraph (2)(p) of Rule 0400-11-01-.04.

The facility is not located in a wetland. A review of the U.S. Fish and Wildlife Service wetland location viewer did not identify any wetland as a part of the facility. The U.S. Fish and Wildlife Service map is attached as Appendix 4. Additionally, the site is part of the former Monsanto industrial facility which operated at the site since 1927.

- xx) The facility must not be located in a 100-year floodplain unless it is demonstrated to the satisfaction of the Commissioner that:
 - I) Location in the floodplain will not restrict the flow of the 100-year flood nor reduce the temporary water storage capacity of the floodplain.

The facility is not within a 100-year floodplain as shown in Appendix 5.

II) The facility is designed, constructed, operated, and maintained to prevent washout of any solid waste.

The proposed C&D processing facility is not located in an existing floodplain. The facility will be constructed such that contact water will be collected either as leachate or stormwater and managed so as to prevent accidental release to the environment.

- xxi) The facility does not:
 - Cause or contribute to the taking of any endangered or threatened species of plants, fish, or wildlife; or
 - II) Result in the destruction or adverse modification of the critical habitat of endangered or threatened species.

This facility does not cause or contribute to the taking of any endangered or threatened species of plants, fish, or wildlife; or result in the destruction or adverse modification of the critical habitat



of endangered or threatened species. See Appendix 6 for iPaC Resource List. Additionally, the site is part of the former Monsanto industrial facility which operated at the site since 1927 which fully mined the area and placed unused fill across the site.

xxii) The owner/operator may not store solid waste until the processing equipment has been installed on-site and is ready for use.

Prior to any recycling or recovery operations all necessary equipment will be on-site and operational at this facility.

xxiii) The owner/operator of a solid waste processing facility which has a solid waste storage capacity of 1000 cubic yards or greater shall file with the Commissioner a performance bond or equivalent cash or securities, payable to the State of Tennessee. Such financial assurance is intended to ensure that adequate financial resources are available to the Commissioner to insure the proper operation, closure, and post closure care of the facility. The types of financial assurance instruments that are acceptable are those specified in subparagraph (3)(d) of Rule 0400-11-01- .03. Such financial assurance shall meet the criteria set forth in T.C.A. § 68-211-116(a) and at subparagraph (3)(b) of Rule 0400-11-01-.03.

The owner/operator shall provide financial assurance as required by the Tennessee Department of Environment and Conservation for this SWP. Storage associated with the processing operations is limited to approximately 4,500 CY overall based upon the area of operations. Complete financial assurance calculations are provided in Appendix 7.

xxiv) The owners or operators proposing a new solid waste processing facility that handles putrescible wastes located within 10,000 feet (3,048 meters) of any airport runway end used by turbojet aircraft or within 5,000 feet (1,524 meters) of any airport runway end used only by piston-type aircraft must include in the permit-by-rule notification a demonstration that the facility does not pose a bird hazard to aircraft. The owners or operators proposing a new solid waste processing facility that handles putrescible wastes located within a five-mile radius of any airport runway end used by turbojet or piston-type aircraft must notify the affected airport and the appropriate Federal Aviation Administration (FAA) office.

No putrescible materials will be located or stored outside other than in appropriate containers, as such birds would not be attracted to the facility. The facility is located greater than 10,000 feet from any aircraft runway end with turbojet aircraft and greater than 5000 feet from any aircraft runway end with piston-type aircraft. FAA will be contacted for review of the facility prior to building construction.

APPENDIX 1 – Permit By Rule Notification



STATE OF TENNESSEE
DEPARTMENT OF ENVIRONMENT AND CONSERVATION
DIVISION OF SOLID WASTE MANAGEMENT
WILLIAM R. SNODGRASS TENNESSEE TOWER
312 ROSA L. PARKS AVENUE, 14TH FLOOR
NASHVILLE, TN 37243

SOLID WASTE PERMIT BY RULE NOTIFICATION

1. TYPE OF PERMIT- BY- RULE REQUESTED	ID# TDEC USE ONLY					
COMPOST FACILITY LAND APPLICATION	TIRE STORAGE FACILITY					
CONVENIENCE CENTER PROCESSING FACILITY	TRANSFER STATION					
2. FACILITY INFORMATION	FACILITY LOCATION COUNTY					
FULL LEGAL NAME OF FACILITY Maury						
TBG C&D Material Recovery Processing Fa	35.659839					
PHYSICAL LOCATION OR ADDRESS OF FACILITY CITY	STATE ZIP LONGITUDE (DECIMAL DEGREES)					
2262 Monsanto Rd. Colur	07.121000					
FACILITY MAILING ADDRESS CITY	STATE ZIP FACILITY EMAIL					
5800 One Perkins Dr. Suite 6A Bator	n Rouge LA 70808 info@trinitybusinessgroup.net					
FACILITY MANAGER OR SITE OPERATOR PHONE (WITH AREA CO	DDE) AFFILIATION OF SITE OPERATOR (IF DIFFERENT FROM PERMITTEE)					
Blake Brian (225) 766-144	General Manager TN Operations					
3. APPLICANT (PERMITTEE)						
	IE (WITH AREA CODE) EMAIL					
	5) 766-1443 info@trinitybusinessgroup.net					
	IE (WITH AREA CODE) EMAIL					
Sidney Brian, Owner (22)	5) 766-1443 sbrian@trinitybusinessgroup.net					
RESPONSIBLE OFFICIAL MAILING ADDRESS	CITY STATE ZIP					
5800 One Perkins Place Dr. Suite 6A	Baton Rouge LA 70808					
LANDOWNER NAME LANDOWNER MAILING						
Star Hill, LLC (TBG subsidary) 5800 One Perkins I	Place Dr. Suite 6A Baton Rouge LA 70808					
	71577					
LANDOWNER SIGNATURE LANDOWNER SIGNATURE	RE LANDOWNER SIGNATURE DATE					
4. WASTE HANDLING DESCRIPTION OF ACTIVITIES AND WASTES HANDLED OR PROCESSED	AMOUNT OF WASTE HANDLED, PROCESSED OR STORED					
The purpose of this process facility is to process, sort and shred (via mechanical	2,500.00 4,500.00					
separation) the incoming municipal solid (MSW) waste to recover recyclable products such as metal, cardboard, organics and plastics. The residual materials will						
be transported to fully permitted Class landfill in the local area approved to accept the material.	WEIGHT VOLUME STORAGE MAX TONS / DAY YARDS / DAY CU YARDS					
5. CERTIFICATION REQUIRED						
I certify under penalty of law that this document and all attachments v	were prepared by me, or under my direction or supervision. The submitted					
information is to the best of my knowledge and belief, true, accurate, a false information, including the possibility of fine and imprisonment.	and complete. I am aware that there are significant penalties for submitting As specified in Tennessee Code Annotated Section 39-16-702(a)(4), this					
declaration is made under penalty of perjury.	Specific of the specific of th					
	As specified in Tennessee Code Annotated Section 39-16-702(a)(4), this state State G. Brian					
SIGNATURE OF PESDONISIRI & OFFICIAL	STATE PRINTED NAME					
SIGNATURE OF RESPONSIBLE OFFICIAL OF PRINTED NAME TENNESSEE: 7						
TITLE NOTARY PUBLIC BATES						
· · · · · · · · · · · · · · · · · · ·	PUBLIC . BOLE A					
TONAL DE HOLLAND	ON COMINGO 7- (5.2)					
SIGNATURE OF NOTARY	DATE COMMISSION EXPIRES					
SIGNATIONE OF 140 PART	- DATE COMMISSION FALIKES					

INSTRUCTIONS FOR SOLID WASTE PERMIT BY RULE NOTIFICATION

COMPLETE THIS FORM FOR EACH FACILITY THAT IS PROCESSING AND/OR DISPOSING OF SOLID WASTE IN TENNESSEE. IF MULTIPLE FACILITIES EXIST OR ARE PLANNED, DESCRIBE EACH FACILITY AND ITS WASTES ON A SEPARATE FORM. SUBMIT COMPLETED DOCUMENT TO THE RESPECTIVE FIELD OFFICE IN YOUR AREA.

1. TYPE OF PERMIT- BY- RULE REQUESTED

TYPE OF PERMIT-BY-RULE

CHECK TYPE OF PERMIT-BY-RULE REQUESTED

2. FACILITY INFORMATION

FULL LEGAL NAME OF FACILITY

ENTER THE FULL LEGAL NAME FOR THIS SITE TO DISTINGUISH IT FROM ANY OTHER SITE THE APPLICANT OR ORGANIZATION MAY OWN OR OPERATE IN TENNESSEE.

ID# (IDENTIFICATION NUMBER)

LEAVE BLANK - TDEC USE ONLY

PHYSICAL LOCATION

INFORMATION (ADDRESS, DIRECTIONS) THAT WILL AID IN FINDING THIS SITE (NO PO BOX NUMBERS!) PROVIDE COUNTY WHERE SITE IS LOCATED. PROVIDE LATITUDE AND LONGITUDE FOR SITE LOCATION IN DECIMAL DEGREES.

FACILITY MAILING ADDRESS

PROVIDE COMPLETE MAILING ADDRESS FOR THIS SITE

NAME OF FACILITY OR SITE MANAGER OR SITE OPERATOR

NAME AND PHONE NUMBER OF PERSON WHO IS RESPONSIBLE FOR THE DIRECTION OF ACTIVITIES AT THIS SITE

AFFILIATION OF SITE OPERATOR (IF DIFFERENT FROM PERMITTEE)

IF SITE IS OPERATED BY PERSON OR ENTITY OTHER THAN PERMITTEE, GIVE NAME OF PERSON, CORPORATION ETC.

APPLICANT (PERMITTEE)

APPLICANT NAME

NAME OF LEGAL ENTITY MAKING APPLICATION FOR PERMIT. THIS NAME WILL BE THE PERMITTEE OF RECORD.

RESPONSIBLE OFFICIAL

PERSON AUTHORIZED TO COMPLETE THIS APPLICATION AND WHO MAY BE CONTACTED BY TDEC FOR ANY FURTHER INFORMATION.

LANDOWNER NAME

PERSON(S) OR ORGANIZATION(S) OF THE IMMEDIATE PROPERTY OWNER(S). ATTACH LETTER FROM LANDOWNER(S).

LANDOWNER SIGNATURE(S)

LANDOWNER(S) MUST SIGN AND DATE APPLICATION

4. WASTE HANDLING

AMOUNT OF WASTE HANDLED / PROCESSED / STORED

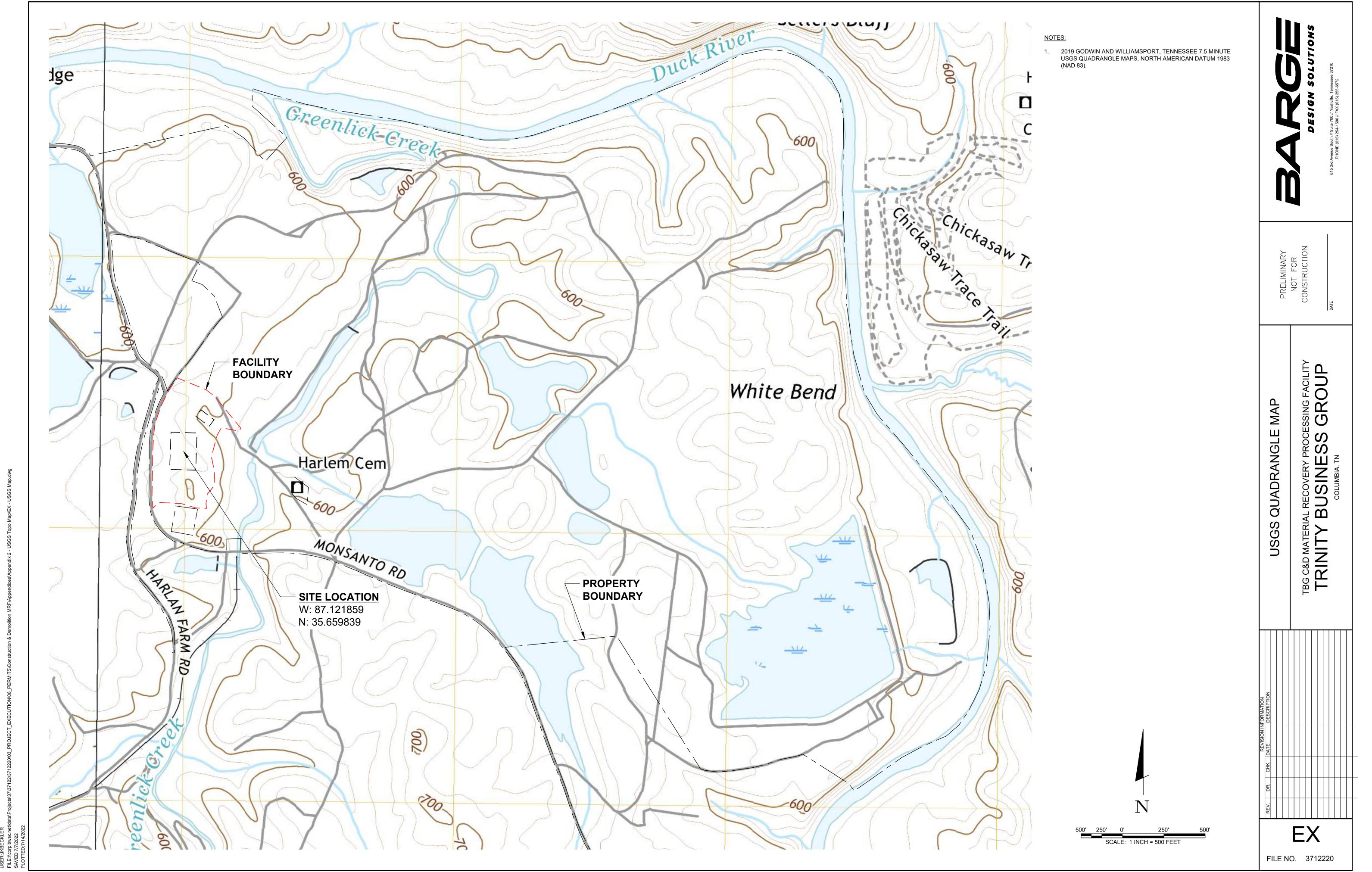
PROVIDE AN ESTIMATE OF THE DAILY WEIGHT (IN TONS) AND/OR VOLUME (IN CU YARDS/DAY) THAT WILL BE HANDLED AT THE FACILITY. INDICATE THE MAXIMUM AMOUNT OF WASTE THAT CAN BE STORED (IN CUBIC YARDS).

5. CERTIFICATION REQUIRED

CERTIFICATION

AFTER ALL DOCUMENTS HAVE BEEN COMPILED FOR SUBMISSION TO THE DIVISION, THE MANAGER OR OWNER RESPONSIBLE FOR THE SITE MUST SIGN THE CERTIFICATION AND GIVE DATE AND TITLE. THIS SIGNATURE MUST BE NOTARIZED.

APPENDIX 2 –USGS Topographic Map



© Copyright 2020, Barge Design Solutions, Inc. ALL RIGHTS RESERVED

APPENDIX 3 – Facility Layout

TBG C&D MATERIALS RECOVERY PROCESSING FACILITY

FOR TRINITY BUSINESS GROUP

COLUMBIA, TN

GENERAL NOTES

 THE EXISTING INFORMATION SHOWN ON THE PLANS IS PER THE ATLANTIC GROUP, LLC, EFFECTIVE DATE FEBRUARY 2022. THE CONTRACTOR SHALL VERIFY EXISTING CONDITIONS AND CONTACT THE ENGINEER IF DISCREPANCIES ARE NOTED.

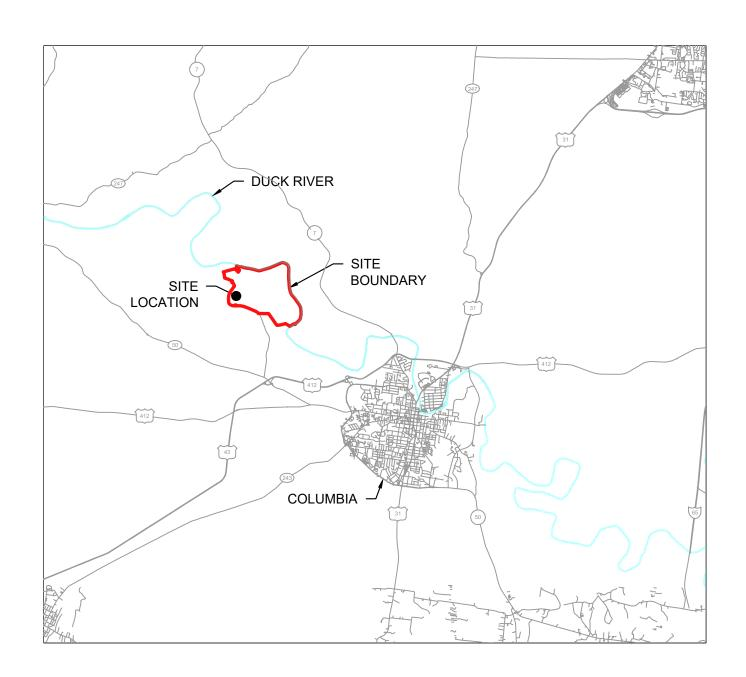
CONTACTS

OPERATOR:

TRINITY BUSINESS GROUP 5800 ONE PERKINS PLACE DR., SUITE 6A BATON ROUGE, LA 70808 CONTACT: SIDNEY BRIAN OFFICE: (225) 776-1443

ENGINEER:

BARGE DESIGN SOLUTIONS 615 3RD AVENUE SOUTH // SUITE 700 NASHVILLE, TN 37210 CONTACT: JASON REPSHER OFFICE: (615) 252-4481



LOCATION MAP NOT TO SCALE

INDEX OF DRAWINGS

SHEET NO.	DESCRIPTION
C1	COVER SHEET
C2	FACILITY SITE PLAN
C3	FACILITY LAYOUT
C4	DETAILS
C5	SU-30 TURNING MOVEMENT
C6	WB-62 TURNING MOVEMENT

PROJECT INFORMATION

PROJECT NAME	C&D MATERIALS RECOVERY PROCESSING FACILITY
PARCEL ID NUMBER	077 001.00
ADDRESS	2262 MONSANTO ROAD COLUMBIA, TN 38401



615 3rd Avenue South // Suite 700 // Nashville, Tennessee 37210 PHONE (615) 254-1500 // FAX (615) 255-6572

DESIGN SOLUTIONS

JULY 25, 2022 PROJECT No. 37122-20

MATERIALS RECOVERY PROCESSING FAC FOR TRINITY BUSINESS GROUP

C1PROJECT No. 37122-20

- PROPERTY BOUNDARIES ARE SHOWN FOR REFERENCE PURPOSES ONLY. LINES ARE BASED ON STATE OF TENNESSEE PROPERTY VIEWER AND ARE APPROXIMATE.
- 2. AERIAL IMAGERY SHOWN IS FROM AN AERIAL SURVEY PERFORMED BY ATLANTIC, LLC EFFECTIVE DATE FEBRUARY 2022.
- EXISTING AERATION BASIN IS PART OF THE EXISTING ON-SITE TREATMENT SYSTEM DISCHARGE PERMIT NPDES TN0001538.

FACILITY BOUNDARY

PROCESSING AREAS

OVERHEAD POWER LINE

PERMITTED FACILITY BOUNDARY

PROPERTY LINE


FEMA ZONE A / AE

CREEK / RIVER

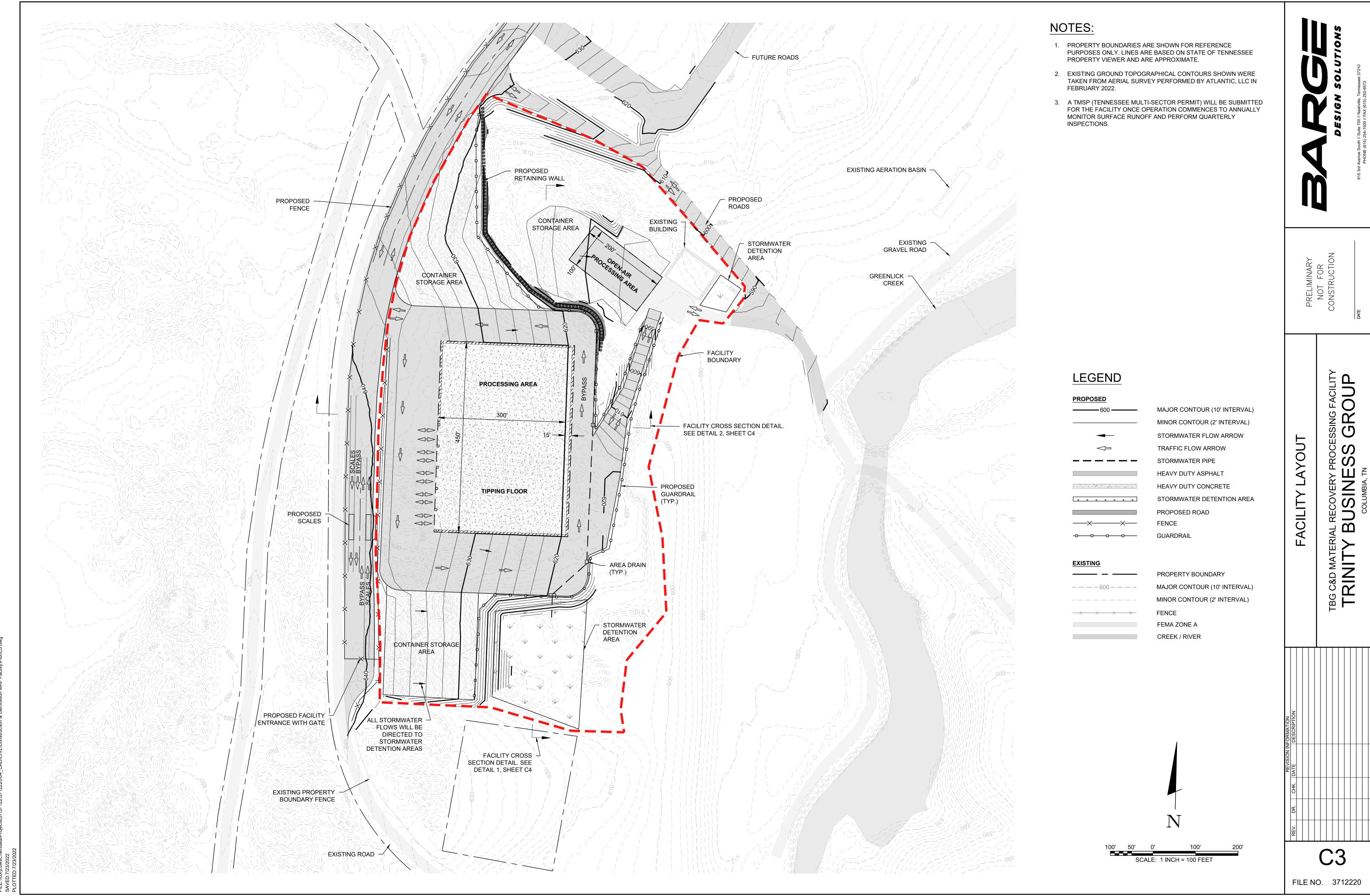
SCALE: 1 INCH = 250 FEET

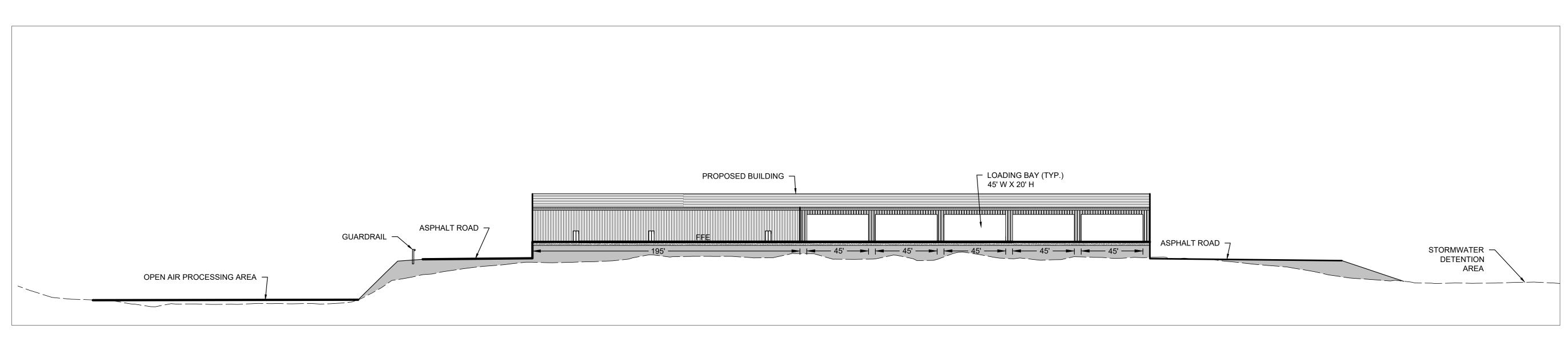
TBG C&D MATERIA

ACILI



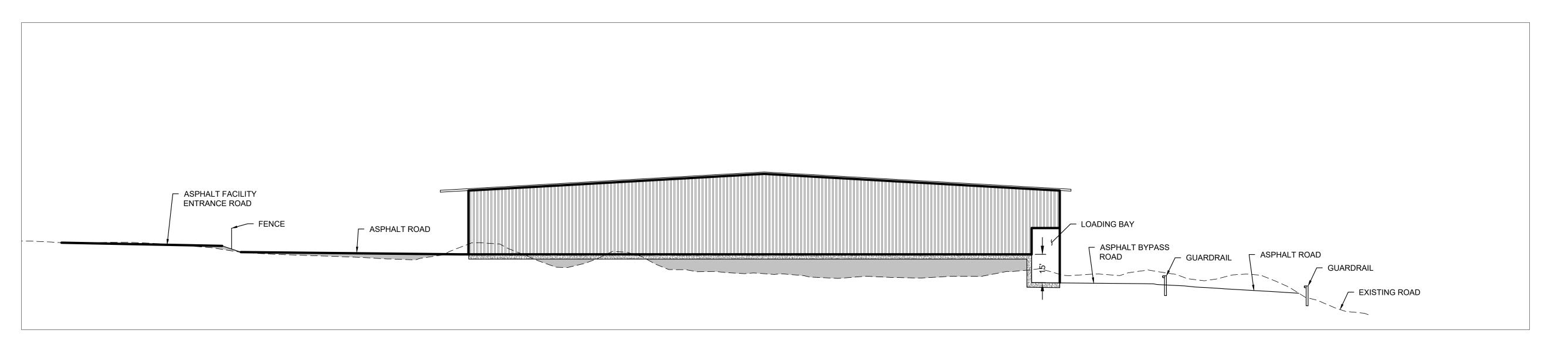
FILE NO. 3712220





CROSS SECTION

SCALE: N.T.S.



2 CROSS SECTION SCALE: N.T.S.

DESIGN SOLUTIONS

PRELIMINARY NOT FOR CONSTRUCTION

ERIAL RECOVERY PROCESSING FACILITY

Y BUSINESS GROUP

COLUMBIA, TN

TBG C&D MATERIAL RECOVERY PRINTY BUSINES

EV. DR. CHK. DATE DESCRIPTION

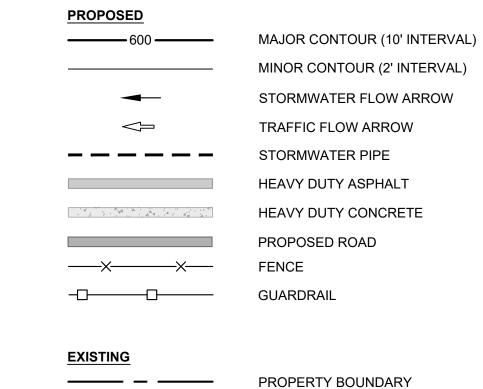
C4

FILE NO. 3712220

NOTES:

- 1. PROPERTY BOUNDARIES ARE SHOWN FOR REFERENCE PURPOSES ONLY. LINES ARE BASED ON STATE OF TENNESSEE PROPERTY VIEWER AND ARE APPROXIMATE.
- 2. EXISTING GROUND TOPOGRAPHICAL CONTOURS SHOWN WERE TAKEN FROM AERIAL SURVEY PERFORMED BY ATLANTIC, LLC IN FEBRUARY 2022.

LEGEND



MAJOR CONTOUR (10' INTERVAL)

MINOR CONTOUR (2' INTERVAL)

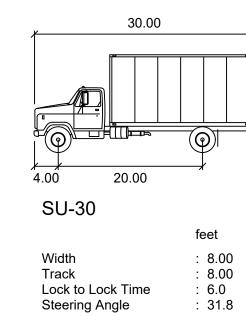
OVERHEAD POWER LINE

FEMA ZONE A / AE

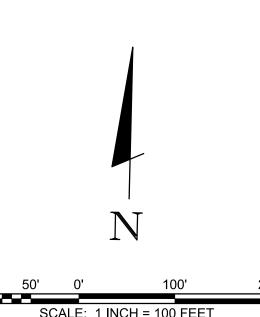
FEMA ZONE X

CREEK / RIVER

DESIGN VEHICLE:



Width Track Lock to Lock Time Steering Angle



C5

ESSING FACILITY GROUP

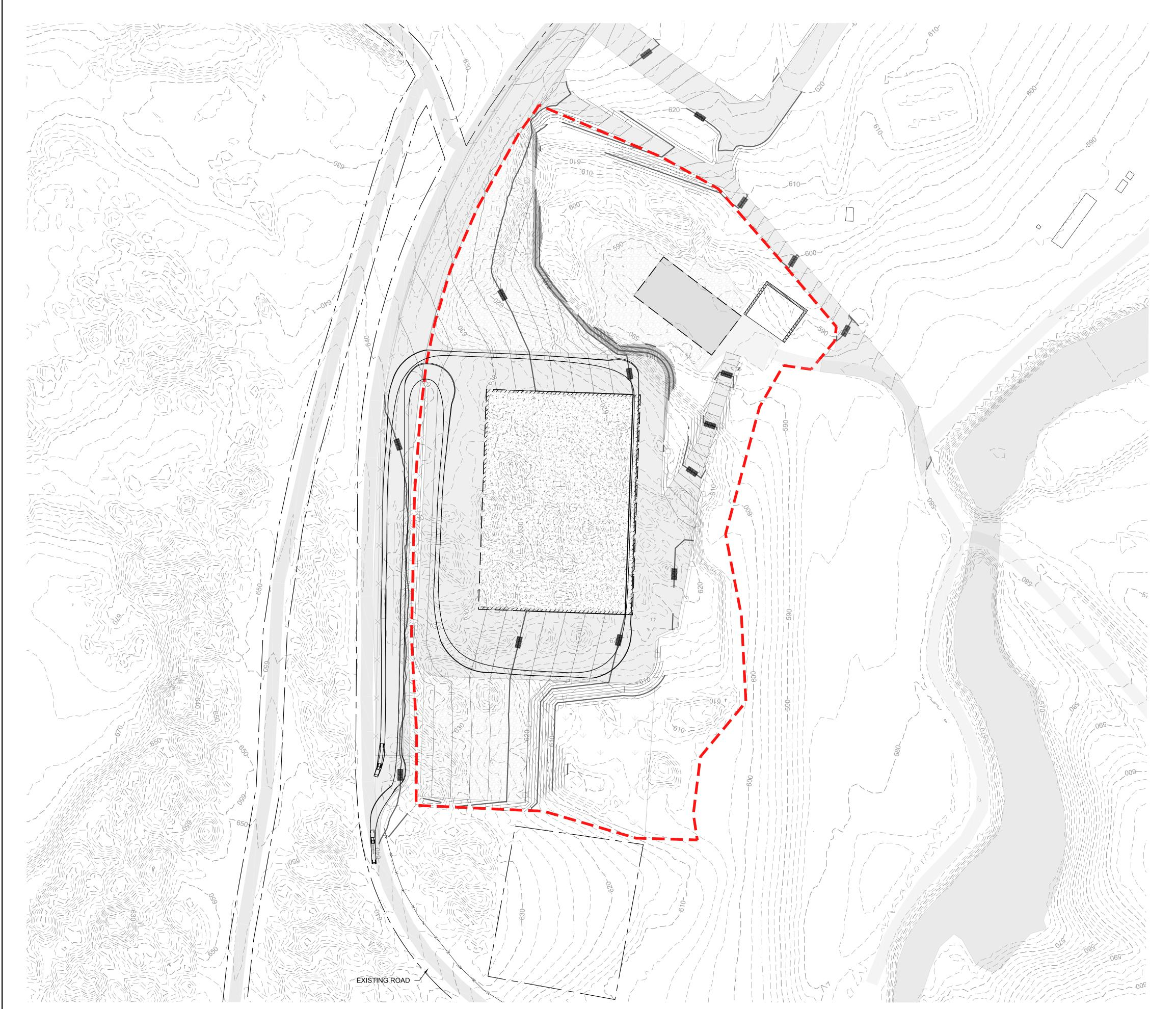
TBG C&D MATERIAL RECTION TRINITY BUS

MOVEMENTS

SU-30 TURNING

FILE NO. 3712220

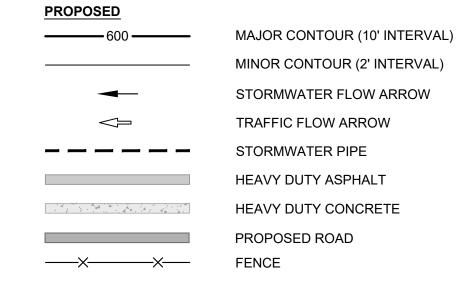
© Copyright 2020, Barge Design Solutions, Inc. ALL RIGHTS RESERVED



NOTES:

- 1. PROPERTY BOUNDARIES ARE SHOWN FOR REFERENCE PURPOSES ONLY. LINES ARE BASED ON STATE OF TENNESSEE PROPERTY VIEWER AND ARE APPROXIMATE.
- 2. EXISTING GROUND TOPOGRAPHICAL CONTOURS SHOWN WERE TAKEN FROM AERIAL SURVEY PERFORMED BY ATLANTIC, LLC IN FEBRUARY 2022.

LEGEND



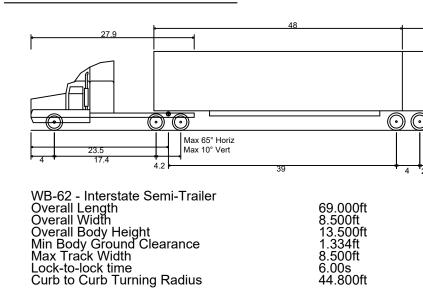


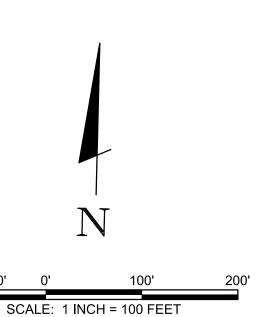
PROPERTY BOUNDARY

GUARDRAIL

MINOR CONTOUR (2' INTERVAL)

DESIGN VEHICLE:





C6

FILE NO. 3712220

ESSING FACILITY GROUP

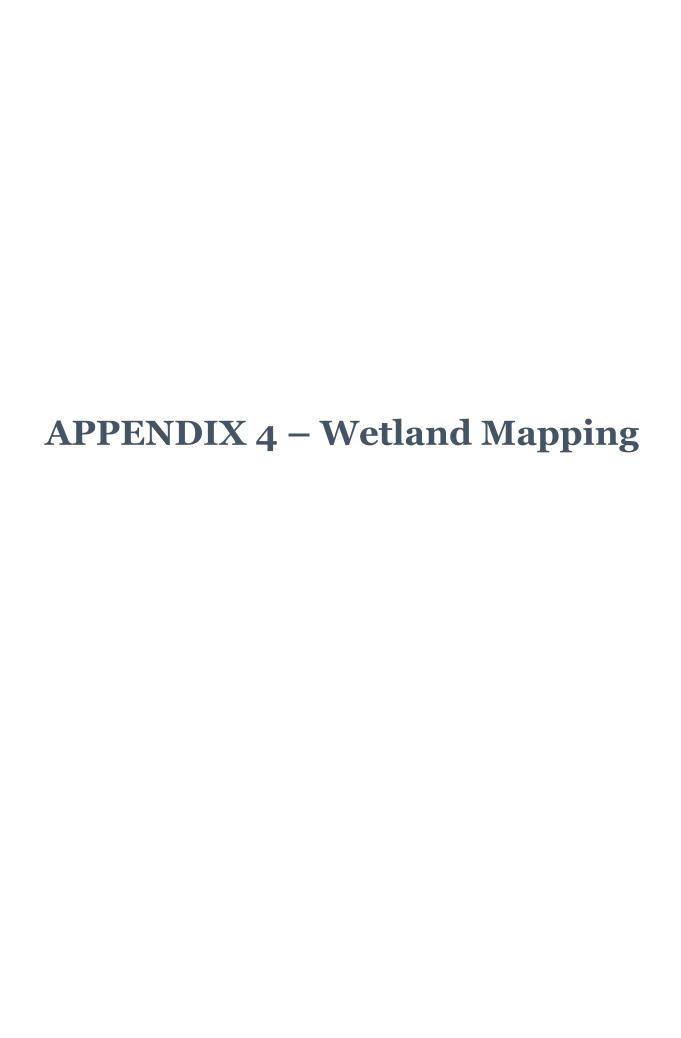
TBG C&D MATERIAL RECTION TRINITY BUS

MOVEMENTS

TURN

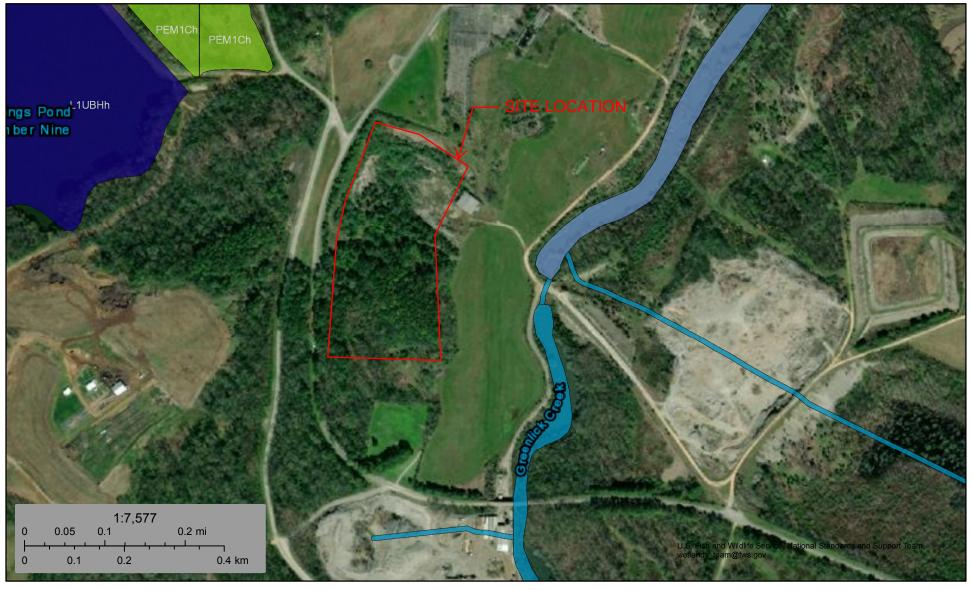
WB-62

© Copyright 2020, Barge Design Solutions, Inc. ALL RIGHTS RESERVED



U.S. Fish and Wildlife Service **National Wetlands Inventory**

C&D PROCESSING FACILITY



July 7, 2022

Wetlands

Estuarine and Marine Deepwater

Estuarine and Marine Wetland

Freshwater Emergent Wetland

Freshwater Forested/Shrub Wetland

Freshwater Pond

Lake

Riverine

Other

This map is for general reference only. The US Fish and Wildlife Service is not responsible for the accuracy or currentness of the base data shown on this map. All wetlands related data should be used in accordance with the layer metadata found on the Wetlands Mapper web site.

APPENDIX 5 – FEMA Floodplain Map

National Flood Hazard Layer FIRMette




Basemap: USGS National Map: Orthoimagery: Data refreshed October, 2020



Legend

SEE FIS REPORT FOR DETAILED LEGEND AND INDEX MAP FOR FIRM PANEL LAYOUT



This map complies with FEMA's standards for the use of digital flood maps if it is not void as described below. The basemap shown complies with FEMA's basemap accuracy standards

an authoritative property location.

The flood hazard information is derived directly from the authoritative NFHL web services provided by FEMA. This map was exported on 5/24/2022 at 12:18 PM and does not reflect changes or amendments subsequent to this date and time. The NFHL and effective information may change or become superseded by new data over time.

This map image is void if the one or more of the following map elements do not appear: basemap imagery, flood zone labels, legend, scale bar, map creation date, community identifiers, FIRM panel number, and FIRM effective date. Map images for unmapped and unmodernized areas cannot be used for regulatory purposes.

APPENDIX 6 – Endangered Species Information

IPaC resource list

This report is an automatically generated list of species and other resources such as critical habitat (collectively referred to as *trust resources*) under the U.S. Fish and Wildlife Service's (USFWS) jurisdiction that are known or expected to be on or near the project area referenced below. The list may also include trust resources that occur outside of the project area, but that could potentially be directly or indirectly affected by activities in the project area. However, determining the likelihood and extent of effects a project may have on trust resources typically requires gathering additional site-specific (e.g., vegetation/species surveys) and project-specific (e.g., magnitude and timing of proposed activities) information.

Below is a summary of the project information you provided and contact information for the USFWS office(s) with jurisdiction in the defined project area. Please read the introduction to each section that follows (Endangered Species, Migratory Birds, USFWS Facilities, and NWI Wetlands) for additional information applicable to the trust resources addressed in that section.

Location

Maury County, Tennessee



Local office

Tennessee Ecological Services Field Office

(931) 528-6481

(931) 528-7075

NOT FOR CONSULTATION

446 Neal Street Cookeville, TN 38501-4027

Endangered species

This resource list is for informational purposes only and does not constitute an analysis of project level impacts.

The primary information used to generate this list is the known or expected range of each species. Additional areas of influence (AOI) for species are also considered. An AOI includes areas outside of the species range if the species could be indirectly affected by activities in that area (e.g., placing a dam upstream of a fish population even if that fish does not occur at the dam site, may indirectly impact the species by reducing or eliminating water flow downstream). Because species can move, and site conditions can change, the species on this list are not guaranteed to be found on or near the project area. To fully determine any potential effects to species, additional site-specific and project-specific information is often required.

Section 7 of the Endangered Species Act **requires** Federal agencies to "request of the Secretary information whether any species which is listed or proposed to be listed may be present in the area of such proposed action" for any project that is conducted, permitted, funded, or licensed by any Federal agency. A letter from the local office and a species list which fulfills this requirement can **only** be obtained by requesting an official species list from either the Regulatory Review section in IPaC (see directions below) or from the local field office directly.

For project evaluations that require USFWS concurrence/review, please return to the IPaC website and request an official species list by doing the following:

- 1. Draw the project location and click CONTINUE.
- 2. Click DEFINE PROJECT.
- 3. Log in (if directed to do so).
- 4. Provide a name and description for your project.
- 5. Click REQUEST SPECIES LIST.

Listed species¹ and their critical habitats are managed by the <u>Ecological Services Program</u> of the U.S. Fish and Wildlife Service (USFWS) and the fisheries division of the National Oceanic and Atmospheric Administration (NOAA Fisheries²).

Species and critical habitats under the sole responsibility of NOAA Fisheries are **not** shown on this list. Please contact <u>NOAA Fisheries</u> for <u>species under their jurisdiction</u>.

1. Species listed under the <u>Endangered Species Act</u> are threatened or endangered; IPaC also shows species that are candidates, or proposed, for listing. See the <u>listing status page</u> for more information. IPaC only shows species that are regulated by USFWS (see FAQ).

2. <u>NOAA Fisheries</u>, also known as the National Marine Fisheries Service (NMFS), is an office of the National Oceanic and Atmospheric Administration within the Department of Commerce.

The following species are potentially affected by activities in this location:

Mammals

NAME STATUS

Gray Bat Myotis grisescens

Endangered

Wherever found

No critical habitat has been designated for this species.

https://ecos.fws.gov/ecp/species/6329

Indiana Bat Myotis sodalis

Endangered

Wherever found

There is **final** critical habitat for this species. The location of the critical habitat is not available.

https://ecos.fws.gov/ecp/species/5949

Northern Long-eared Bat Myotis septentrionalis

Threatened

Wherever found

No critical habitat has been designated for this species.

https://ecos.fws.gov/ecp/species/9045

Fishes

NAME STATUS

Pygmy Madtom Noturus stanauli

Endangered

Wherever found

No critical habitat has been designated for this species.

https://ecos.fws.gov/ecp/species/7873

Clams

NAME STATUS

Birdwing Pearlymussel Lemiox rimosus

EXPN

No critical habitat has been designated for this species.

https://ecos.fws.gov/ecp/species/6636

Cracking Pearlymussel Hemistena lata

Endangered

No critical habitat has been designated for this species.

https://ecos.fws.gov/ecp/species/4130

Cumberland Monkeyface (pearlymussel) Theliderma

EXPN

intermedia

No critical habitat has been designated for this species.

https://ecos.fws.gov/ecp/species/6999

Cumberlandian Combshell Epioblasma brevidens

Endangered

There is **final** critical habitat for this species. The location of the critical habitat is not available.

https://ecos.fws.gov/ecp/species/3119

Orangefoot Pimpleback (pearlymussel) Plethobasus

Endangered

cooperianus

Wherever found

No critical habitat has been designated for this species.

https://ecos.fws.gov/ecp/species/1132

Oyster Mussel Epioblasma capsaeformis

Endangered

There is **final** critical habitat for this species. The location of the critical habitat is not available.

https://ecos.fws.gov/ecp/species/2099

Pale Lilliput (pearlymussel) Toxolasma cylindrellus

Endangered

Wherever found

No critical habitat has been designated for this species.

https://ecos.fws.gov/ecp/species/3118

Rabbitsfoot Quadrula cylindrica cylindrica

Threatened

Wherever found

There is **final** critical habitat for this species. The location of the critical habitat is not available.

https://ecos.fws.gov/ecp/species/5165

Slabside Pearlymussel Pleuronaia dolabelloides

Endangered

Wherever found

There is **final** critical habitat for this species. The location of the critical habitat is not available.

https://ecos.fws.gov/ecp/species/1518

Turgid Blossom (pearlymussel) Epioblasma turgidula

Endangered

No critical habitat has been designated for this species.

https://ecos.fws.gov/ecp/species/7659

Insects

NAME STATUS

Monarch Butterfly Danaus plexippus

Candidate

Wherever found

No critical habitat has been designated for this species.

https://ecos.fws.gov/ecp/species/9743

Flowering Plants

NAME STATUS

Leafy Prairie-clover Dalea foliosa

Endangered

Wherever found

No critical habitat has been designated for this species.

https://ecos.fws.gov/ecp/species/5498

Prices Potato-bean Apios priceana

Threatened

No critical habitat has been designated for this species.

https://ecos.fws.gov/ecp/species/7422

Short's Bladderpod Physaria globosa

Endangered

Wherever found

There is **final** critical habitat for this species. The location of the critical habitat is not available.

https://ecos.fws.gov/ecp/species/7206

Tennessee Yellow-eyed Grass Xyris tennesseensis

Endangered

Wherever found

No critical habitat has been designated for this species.

https://ecos.fws.gov/ecp/species/6010

Critical habitats

Potential effects to critical habitat(s) in this location must be analyzed along with the endangered species themselves.

THERE ARE NO CRITICAL HABITATS AT THIS LOCATION.

Migratory birds

Certain birds are protected under the Migratory Bird Treaty Act¹ and the Bald and Golden Eagle Protection Act².

Any person or organization who plans or conducts activities that may result in impacts to migratory birds, eagles, and their habitats should follow appropriate regulations and consider implementing appropriate conservation measures, as described <u>below</u>.

- 1. The Migratory Birds Treaty Act of 1918.
- 2. The Bald and Golden Eagle Protection Act of 1940.

Additional information can be found using the following links:

- Birds of Conservation Concern https://www.fws.gov/program/migratory-birds/species
- Measures for avoiding and minimizing impacts to birds
 https://www.fws.gov/library/collections/avoiding-and-minimizing-incidental-take-migratory-birds
- Nationwide conservation measures for birds https://www.fws.gov/sites/default/files/documents/nationwide-standard-conservation-measures.pdf

The birds listed below are birds of particular concern either because they occur on the USFWS Birds of Conservation Concern (BCC) list or warrant special attention in your project location. To learn more about the levels of concern for birds on your list and how this list is generated, see the FAQ below. This is not a list of every bird you may find in this location, nor a guarantee that every bird on this list will be found in your project area. To see exact locations of where birders and the general public have sighted birds in and around your project area, visit the E-bird data mapping tool (Tip: enter your location, desired date range and a species on your list). For projects that occur off the Atlantic Coast, additional maps and models detailing the relative occurrence and abundance of bird species on your list are available. Links to additional information about Atlantic Coast birds, and other important information about your migratory bird list, including how to properly interpret and use your migratory bird report, can be found below.

For guidance on when to schedule activities or implement avoidance and minimization measures to reduce impacts to migratory birds on your list, click on the PROBABILITY OF PRESENCE SUMMARY at the top of your list to see when these birds are most likely to be present and breeding in your project area.

NAME

BREEDING SEASON (IF A
BREEDING SEASON IS
INDICATED FOR A BIRD ON
YOUR LIST, THE BIRD MAY
BREED IN YOUR PROJECT AREA
SOMETIME WITHIN THE
TIMEFRAME SPECIFIED, WHICH

IS A VERY LIBERAL ESTIMATE
OF THE DATES INSIDE WHICH
THE BIRD BREEDS ACROSS ITS
ENTIRE RANGE. "BREEDS
ELSEWHERE" INDICATES THAT
THE BIRD DOES NOT LIKELY
BREED IN YOUR PROJECT
AREA.)

Bald Eagle Haliaeetus leucocephalus

This is not a Bird of Conservation Concern (BCC) in this area, but warrants attention because of the Eagle Act or for potential susceptibilities in offshore areas from certain types of development or activities.

https://ecos.fws.gov/ecp/species/1626

Breeds Sep 1 to Jul 31

Eastern Whip-poor-will Antrostomus vociferus

This is a Bird of Conservation Concern (BCC) throughout its range in the continental USA and Alaska.

Breeds May 1 to Aug 20

Kentucky Warbler Oporornis formosus

This is a Bird of Conservation Concern (BCC) throughout its range in the continental USA and Alaska.

Breeds Apr 20 to Aug 20

Prairie Warbler Dendroica discolor

This is a Bird of Conservation Concern (BCC) throughout its range in the continental USA and Alaska.

Breeds May 1 to Jul 31

Prothonotary Warbler Protonotaria citrea

This is a Bird of Conservation Concern (BCC) throughout its range in the continental USA and Alaska.

Breeds Apr 1 to Jul 31

Rusty Blackbird Euphagus carolinus

This is a Bird of Conservation Concern (BCC) only in particular Bird Conservation Regions (BCRs) in the continental USA

Breeds elsewhere

Wood Thrush Hylocichla mustelina

This is a Bird of Conservation Concern (BCC) throughout its range in the continental USA and Alaska.

Breeds May 10 to Aug 31

Probability of Presence Summary

The graphs below provide our best understanding of when birds of concern are most likely to be present in your project area. This information can be used to tailor and schedule your project activities to avoid or minimize impacts to birds. Please make sure you read and understand the FAQ "Proper Interpretation and Use of Your Migratory Bird Report" before using or attempting to interpret this report.

Probability of Presence (■)

Each green bar represents the bird's relative probability of presence in the 10km grid cell(s) your project overlaps during a particular week of the year. (A year is represented as 12 4-week months.) A taller bar indicates a higher probability of species presence. The survey effort (see below) can be used to establish a level of confidence in the presence score. One can have higher confidence in the presence score if the corresponding survey effort is also high.

How is the probability of presence score calculated? The calculation is done in three steps:

- 1. The probability of presence for each week is calculated as the number of survey events in the week where the species was detected divided by the total number of survey events for that week. For example, if in week 12 there were 20 survey events and the Spotted Towhee was found in 5 of them, the probability of presence of the Spotted Towhee in week 12 is 0.25.
- 2. To properly present the pattern of presence across the year, the relative probability of presence is calculated. This is the probability of presence divided by the maximum probability of presence across all weeks. For example, imagine the probability of presence in week 20 for the Spotted Towhee is 0.05, and that the probability of presence at week 12 (0.25) is the maximum of any week of the year. The relative probability of presence on week 12 is 0.25/0.25 = 1; at week 20 it is 0.05/0.25 = 0.2.
- 3. The relative probability of presence calculated in the previous step undergoes a statistical conversion so that all possible values fall between 0 and 10, inclusive. This is the probability of presence score.

To see a bar's probability of presence score, simply hover your mouse cursor over the bar.

Breeding Season (

Yellow bars denote a very liberal estimate of the time-frame inside which the bird breeds across its entire range. If there are no yellow bars shown for a bird, it does not breed in your project area.

Survey Effort (I)

Vertical black lines superimposed on probability of presence bars indicate the number of surveys performed for that species in the 10km grid cell(s) your project area overlaps. The number of surveys is expressed as a range, for example, 33 to 64 surveys.

To see a bar's survey effort range, simply hover your mouse cursor over the bar.

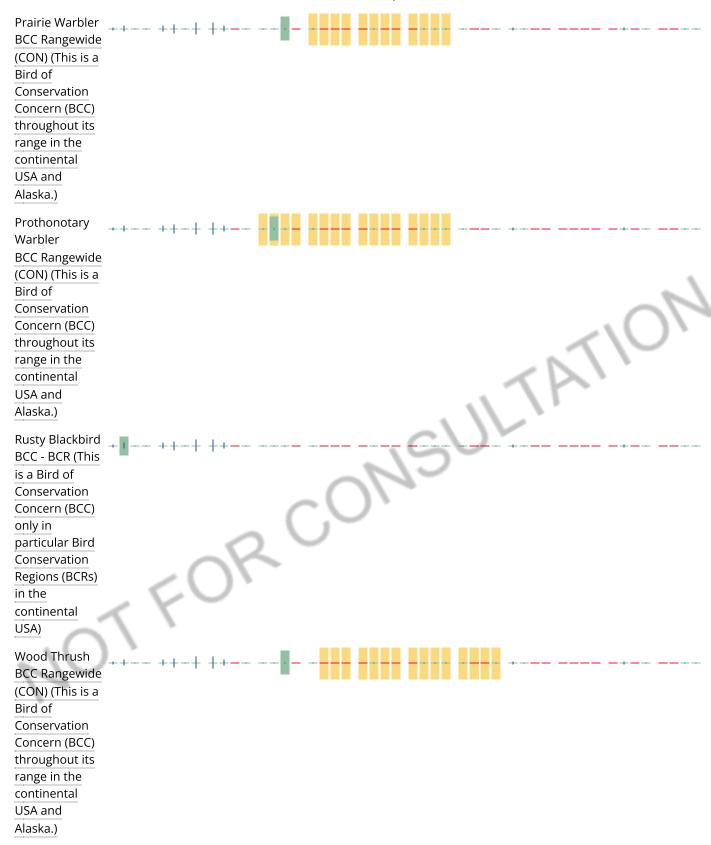
No Data (-)

A week is marked as having no data if there were no survey events for that week.

Survey Timeframe

Surveys from only the last 10 years are used in order to ensure delivery of currently relevant information. The exception to this is areas off the Atlantic coast, where bird returns are based on all years of available data, since data in these areas is currently much more sparse.





Tell me more about conservation measures I can implement to avoid or minimize impacts to migratory birds.

<u>Nationwide Conservation Measures</u> describes measures that can help avoid and minimize impacts to all birds at any location year round. Implementation of these measures is particularly important when birds are most likely to occur in the project area. When birds may be breeding in the area, identifying the

locations of any active nests and avoiding their destruction is a very helpful impact minimization measure. To see when birds are most likely to occur and be breeding in your project area, view the Probability of Presence Summary. <u>Additional measures</u> or <u>permits</u> may be advisable depending on the type of activity you are conducting and the type of infrastructure or bird species present on your project site.

What does IPaC use to generate the migratory birds potentially occurring in my specified location?

The Migratory Bird Resource List is comprised of USFWS <u>Birds of Conservation Concern (BCC)</u> and other species that may warrant special attention in your project location.

The migratory bird list generated for your project is derived from data provided by the <u>Avian Knowledge Network (AKN)</u>. The AKN data is based on a growing collection of <u>survey</u>, <u>banding</u>, <u>and citizen science datasets</u> and is queried and filtered to return a list of those birds reported as occurring in the 10km grid cell(s) which your project intersects, and that have been identified as warranting special attention because they are a BCC species in that area, an eagle (<u>Eagle Act</u> requirements may apply), or a species that has a particular vulnerability to offshore activities or development.

Again, the Migratory Bird Resource list includes only a subset of birds that may occur in your project area. It is not representative of all birds that may occur in your project area. To get a list of all birds potentially present in your project area, please visit the <u>AKN Phenology Tool</u>.

What does IPaC use to generate the probability of presence graphs for the migratory birds potentially occurring in my specified location?

The probability of presence graphs associated with your migratory bird list are based on data provided by the <u>Avian Knowledge Network (AKN)</u>. This data is derived from a growing collection of <u>survey, banding, and citizen science datasets</u>.

Probability of presence data is continuously being updated as new and better information becomes available. To learn more about how the probability of presence graphs are produced and how to interpret them, go the Probability of Presence Summary and then click on the "Tell me about these graphs" link.

How do I know if a bird is breeding, wintering, migrating or present year-round in my project area?

To see what part of a particular bird's range your project area falls within (i.e. breeding, wintering, migrating or year-round), you may refer to the following resources: The Cornell Lab of Ornithology All About Birds Bird Guide, or (if you are unsuccessful in locating the bird of interest there), the Cornell Lab of Ornithology Neotropical Birds guide. If a bird on your migratory bird species list has a breeding season associated with it, if that bird does occur in your project area, there may be nests present at some point within the timeframe specified. If "Breeds elsewhere" is indicated, then the bird likely does not breed in your project area.

What are the levels of concern for migratory birds?

Migratory birds delivered through IPaC fall into the following distinct categories of concern:

- 1. "BCC Rangewide" birds are <u>Birds of Conservation Concern</u> (BCC) that are of concern throughout their range anywhere within the USA (including Hawaii, the Pacific Islands, Puerto Rico, and the Virgin Islands);
- 2. "BCC BCR" birds are BCCs that are of concern only in particular Bird Conservation Regions (BCRs) in the continental USA; and

3. "Non-BCC - Vulnerable" birds are not BCC species in your project area, but appear on your list either because of the <u>Eagle Act</u> requirements (for eagles) or (for non-eagles) potential susceptibilities in offshore areas from certain types of development or activities (e.g. offshore energy development or longline fishing).

Although it is important to try to avoid and minimize impacts to all birds, efforts should be made, in particular, to avoid and minimize impacts to the birds on this list, especially eagles and BCC species of rangewide concern. For more information on conservation measures you can implement to help avoid and minimize migratory bird impacts and requirements for eagles, please see the FAQs for these topics.

Details about birds that are potentially affected by offshore projects

For additional details about the relative occurrence and abundance of both individual bird species and groups of bird species within your project area off the Atlantic Coast, please visit the Northeast Ocean Data Portal. The Portal also offers data and information about other taxa besides birds that may be helpful to you in your project review. Alternately, you may download the bird model results files underlying the portal maps through the NOAA NCCOS Integrative Statistical Modeling and Predictive Mapping of Marine Bird Distributions and Abundance on the Atlantic Outer Continental Shelf project webpage.

Bird tracking data can also provide additional details about occurrence and habitat use throughout the year, including migration. Models relying on survey data may not include this information. For additional information on marine bird tracking data, see the <u>Diving Bird Study</u> and the <u>nanotag studies</u> or contact <u>Caleb Spiegel</u> or <u>Pam Loring</u>.

What if I have eagles on my list?

If your project has the potential to disturb or kill eagles, you may need to <u>obtain a permit</u> to avoid violating the Eagle Act should such impacts occur.

Proper Interpretation and Use of Your Migratory Bird Report

The migratory bird list generated is not a list of all birds in your project area, only a subset of birds of priority concern. To learn more about how your list is generated, and see options for identifying what other birds may be in your project area, please see the FAQ "What does IPaC use to generate the migratory birds potentially occurring in my specified location". Please be aware this report provides the "probability of presence" of birds within the 10 km grid cell(s) that overlap your project; not your exact project footprint. On the graphs provided, please also look carefully at the survey effort (indicated by the black vertical bar) and for the existence of the "no data" indicator (a red horizontal bar). A high survey effort is the key component. If the survey effort is high, then the probability of presence score can be viewed as more dependable. In contrast, a low survey effort bar or no data bar means a lack of data and, therefore, a lack of certainty about presence of the species. This list is not perfect; it is simply a starting point for identifying what birds of concern have the potential to be in your project area, when they might be there, and if they might be breeding (which means nests might be present). The list helps you know what to look for to confirm presence, and helps guide you in knowing when to implement conservation measures to avoid or minimize potential impacts from your project activities, should presence be confirmed. To learn more about conservation measures, visit the FAO "Tell me about conservation measures I can implement to avoid or minimize impacts to migratory birds" at the bottom of your migratory bird trust resources page.

Coastal Barrier Resources System

Projects within the John H. Chafee Coastal Barrier Resources System (CBRS) may be subject to the restrictions on federal expenditures and financial assistance and the consultation requirements of the Coastal Barrier Resources Act (CBRA) (16 U.S.C. 3501 et seq.). For more information, please contact the local Ecological Services Field Office or visit the CBRA Consultations website. The CBRA website provides tools such as a flow chart to help determine whether consultation is required and a template to facilitate the consultation process.

THERE ARE NO KNOWN COASTAL BARRIERS AT THIS LOCATION.

Data limitations

The CBRS boundaries used in IPaC are representations of the controlling boundaries, which are depicted on the <u>official CBRS maps</u>. The boundaries depicted in this layer are not to be considered authoritative for in/out determinations close to a CBRS boundary (i.e., within the "CBRS Buffer Zone" that appears as a hatched area on either side of the boundary). For projects that are very close to a CBRS boundary but do not clearly intersect a unit, you may contact the Service for an official determination by following the instructions here: https://www.fws.gov/service/coastal-barrier-resources-system-property-documentation

Data exclusions

CBRS units extend seaward out to either the 20- or 30-foot bathymetric contour (depending on the location of the unit). The true seaward extent of the units is not shown in the CBRS data, therefore projects in the offshore areas of units (e.g., dredging, breakwaters, offshore wind energy or oil and gas projects) may be subject to CBRA even if they do not intersect the CBRS data. For additional information, please contact CBRA@fws.gov.

Facilities

National Wildlife Refuge lands

Any activity proposed on lands managed by the <u>National Wildlife Refuge</u> system must undergo a 'Compatibility Determination' conducted by the Refuge. Please contact the individual Refuges to discuss any questions or concerns.

THERE ARE NO REFUGE LANDS AT THIS LOCATION.

Fish hatcheries

THERE ARE NO FISH HATCHERIES AT THIS LOCATION.

Wetlands in the National Wetlands Inventory

Impacts to <u>NWI wetlands</u> and other aquatic habitats may be subject to regulation under Section 404 of the Clean Water Act, or other State/Federal statutes.

For more information please contact the Regulatory Program of the local <u>U.S. Army Corps of Engineers District</u>.

WETLAND INFORMATION IS NOT AVAILABLE AT THIS TIME

This can happen when the National Wetlands Inventory (NWI) map service is unavailable, or for very large projects that intersect many wetland areas. Try again, or visit the <u>NWI map</u> to view wetlands at this location.

Data limitations

The Service's objective of mapping wetlands and deepwater habitats is to produce reconnaissance level information on the location, type and size of these resources. The maps are prepared from the analysis of high altitude imagery. Wetlands are identified based on vegetation, visible hydrology and geography. A margin of error is inherent in the use of imagery; thus, detailed on-the-ground inspection of any particular site may result in revision of the wetland boundaries or classification established through image analysis.

The accuracy of image interpretation depends on the quality of the imagery, the experience of the image analysts, the amount and quality of the collateral data and the amount of ground truth verification work conducted. Metadata should be consulted to determine the date of the source imagery used and any mapping problems.

Wetlands or other mapped features may have changed since the date of the imagery or field work. There may be occasional differences in polygon boundaries or classifications between the information depicted on the map and the actual conditions on site.

Data exclusions

Certain wetland habitats are excluded from the National mapping program because of the limitations of aerial imagery as the primary data source used to detect wetlands. These habitats include seagrasses or submerged aquatic vegetation that are found in the intertidal and subtidal zones of estuaries and nearshore coastal waters. Some deepwater reef communities (coral or tuberficid worm reefs) have also been excluded from the inventory. These habitats, because of their depth, go undetected by aerial imagery.

Data precautions

Federal, state, and local regulatory agencies with jurisdiction over wetlands may define and describe wetlands in a different manner than that used in this inventory. There is no attempt, in either the design or products of this inventory, to define the limits of proprietary jurisdiction of any Federal, state, or local government or to establish the geographical scope of the regulatory programs of government agencies. Persons intending to engage in activities involving modifications within or adjacent to wetland areas should seek the advice of appropriate federal, state, or local agencies concerning specified agency regulatory programs and proprietary jurisdictions that may affect such activities.

OT FOR CONSULTATIO

APPENDIX 7 – Financial Assurance

Estimated Costs for Closure / Post-Closure TBG C&D Material Recovery Processing Facility

Closure Tasks	Unit	2022 Unit Cost \$		Total Units	2022 Total Cost	
1. Closure Operating Cost (Maintain Facility)					\$	20,800
Labor (Full time, Two On-site employees for 1 Month)	HR	\$	15.00	320	\$	4,800
Equipment (Maintenance, Cleaning)	LS	\$	10,000	1	\$	10,000
Maintenance	LS	\$	5,000	1	\$	5,000
Cleaning	LS	\$	1,000	1	\$	1,000
2. Disposal and Hauling of Municipal Solid Waste					\$	281,250
Loading, Disposal Cost	TON	\$	38.0	5625	\$	213,750
Hauling Transportation Cost	TON	\$	12.0	5625	\$	67,500
			Total Closure Costs		\$	302,050

Contingency (TDEC Requirement)	Closure Cost		Post Closure Cost	% Contingency Total Conting		tingency
20% of Total Closure Plus Post-Closure Costs	\$	302,050	N/A	20%	\$	60,410
			Total Contingency Costs		\$	60,410

Total Costs	\$ 362,460
	 ,