


TENNESSEE DEPARTMENT OF ENVIRONMENT AND CONSERVATION

Division of Water Resources

William R. Snodgrass Tennessee Tower, 312 Rosa L. Parks Avenue, 11th Floor, Nashville, Tennessee 37243 1-888-891-8332 (TDEC)

Notice of Intent (NOI) for General NPDES Permit for Stormwater Discharges from Construction Activities (TNR100000)

Site or Project Name: 1311-131	9 Baptist Wo	rld Center		NPDES Tr Number: 7	-	
Street Address 1311-1319 Baptist World Center			Constructi	on Start Date:	12/21	
or Location:	list world Cer			Estimated	End Date:	12*22
Site 15 Residential Un	ite			Latitude (d	dd.dddd):	36.19550
Description:		<u> </u>		Longitude	(-dd.dddd):	86.78029
County(ies): Davidson		MS4 (if applicable): Na	ashville	Acres Dist	turbed:	1.0
Check box if a SWPPP is attached	i: 🗹 Chec	k box if a site location m	ap is attached: 🔽	Total Acre	es:	1.23
Check the appropriate box(s) if the	re are streams	and/or wetlands on or a	djacent to the construc	ction site:	Streams	Wetlands
Has a jurisdictional determination to Note: if yes, attach the jurisdictional			tifying waters of the Un	ited States	s?: Yes [No 🗸
If an Aquatic Resource Alteration F	ermit (ARAP)	has been obtained for th	is site, what is the perr	mit number	? NR(S)	
Receiving waters: Cumberland	River					
Site Owner/Developer (Primary over construction plans and specification)	ications): 131	1 BWC PARTNERS,	LLC			
For corporate entities only, provide (an incorrect SOS control number	correct Tenne may delay NO	essee Secretary of State I processing)	(SOS) Control Number	er: 00113	0533	
Site Owner or Developer Contact I			Title or Position:			
MATT WHITE CO	4 BULDIA	14 GROUP LLC	OWNE	R		
Mailing Address: 4845 MANASS		7-7-	City: Brentwood		e: TN	Zip: 37027
Phone: ()	Fax: ()		E-mail: MATT	- CWE	BUILDING	GROUP . COM
Optional Contact:			Title or Position:	•		
Mailing Address:			City:	Stat	e:	Zip:
Phone: ()	Fax: ()		E-mail:			
Owner/Developer(s) Certificatio	n: (must be sigr	ned by president, vice-pre	sident or equivalent, or	ranking ele	cted official) (Pr	imary Permittee)
I certify under penalty of law that this do best of my knowledge and belief, true possibility of fine and imprisonment. As	, accurate, and	complete. I am aware that	there are significant pena	alties for sul	bmitting false info made under pena	ormation, including the lty of perjury.
Owner/Developer Name (print/type	: MATT	WHITE	Signature:	HUL	Date:	11/23/21
Owner/Developer Name (print/type):		Signature: D		Date:	Pate:	
Contractor Certification: (must b	e signed by pre	esident, vice-president o	r equivalent, or ranking	g elected o	fficial) (Second	lary Permittee)
I certify under penalty of law that I have reviewed this document, any attachments, and the SWPPP referenced above. Based on my inquiry of the construction site owner/developer identified above and/or my inquiry of the person directly responsible for assembling this NOI and SWPPP, I believe the information submitted is accurate. I am aware that this NOI, if approved, makes the above-described construction activity subject to NPDES permit number TNR100000, and that certain of my activities on-site are thereby regulated. I am aware that there are significant penalties, including the possibility of fine and imprisonment for knowing violations, and for failure to comply with these permit requirements. As specified in Tennessee Code Annotated Section 39-16- 702(a)(4), this declaration is made under penalty of perjury.						
Contractor name, address, and SOS control number (if applicable):		Signature: Date:		:		
OFFICIAL STATE USE ONLY			-		7	
Received Date: 11.30.21 Reviewer:		Field Office:	Permit Tracking Number: 1	Exceptional TN Water:		TN Water:
	uatic Flora/Fauna:	SOS Corporate Status:	Waters with Unavailable P			overage Date:



STORM WATER POLLUTION PREVENTION PLAN

(1311-1319 Baptist World Center.)


SWPPP Requiremen	ts
------------------	----

1.1. Has the SWPPP template been prepared by an individual that has the following certifications
(3.1.1) Yes No (check all that apply below)
1.1.1.1. Certified Professional in Erosion and Sediment Control (CPESC); or
1.1.1.2. TDEC Level II
1.2. Do the EPSC plans involve structural design, hydraulic, hydrologic or other engineering calculations for EPSC structural measures (sediment basins, etc.)? Yes ⋈ no (3.1.1)
If yes, have the EPSC plans been prepared, stamped and certified by a Licensed Professional Engineer or Landscape Architect?
⊠Yes
1.3. Do the project stormwater outfalls discharge into the following? yes \square no \boxtimes (check all that
apply below)
1.3.1. Impaired waters (303d for Siltation or Habitat Alteration)
1.3.2. Tennessee known Exceptional Waters
If yes, have the EPSC plans been prepared by an individual who has completed TDEC Level II? $x \subseteq Y$ Yes $x \subseteq Y$ No $x \in $
If yes, has the SWPPP Template been prepared by an individual who has completed TDEC Level II? \square Yes \square No \boxtimes n/a
Site Assessments
Quality Assurance Site Assessments of Erosion Prevention and Sediment Controls required:
yes no no

A. SITE INFORMATION


1. Project Description:

The proposed site area is 2.47 ac, located at 1311-1319 Baptist World Center. Nashville, TN Metro Map 71-14, Parcels 99, 100, 103, 1E00200CO, 1E90000CO, 1F00100CO, 1F00200CO & 1F90000CO per the Davidson County Tax Accessor). The purpose of the document and its associated Notice of Intent is for the disturbance 0.99 acres in order to construct a single family residential development (and its associated infrastructure.)



This Storm Water Pollution Prevention Plan has been drafted to serve as a supporting document to the Notice of Intent it is being filed with.

- **a. Area of Coverage Description:** Site area is 0.99 acres.
- **b. Proposed Area of Coverage:** The total area of disturbance proposed through this document is 0.99 acres and is depicted by the heavy contour lines shown on the attached plan. This project does not propose greater than 50 acres of disturbance at any time
- c. Construction Sequence: The sequence of major activities that will entail the disturbance of soils within the site include the following in this order: installation of erosion control measures, tree removal, mass grading, instillation of stormwater infrastructure and public utilities, final grading of roads, paving of roads, final site stabilization.
- **d. Topographic Information:** The existing topography within the areas of disturbance is moderate, ranging from 5-15%. Any proposed grading that results in a 3:1 slope is to be stabilized using erosion control matting, as shown on the plans attached to this SWPPP.
- **e. Soil Information:** A copy of the NRCS Soil Survey maps for this site have been attached with to this document and shows this area consisting of Class 'B', soils such as McB.
- **Runoff Coefficient Information:** The composite runoff coefficient (c) for this site as a whole after construction is complete will be approximately 0.5 (based on the Rational Method for determining peak discharge, Q=ciA where c is the runoff coefficient). Prior to the initial disturbance, the site consisted of undeveloped heavily vegetated woodlands.
- g. Limits of Disturbance and Proposed Measures: Please refer to attached construction plans for proposed measures for erosion prevention and sediment control. The area to be disturbed is shown on the approved grading plans by solid contours, and the dashed and/or shaded contours represent existing ground and areas to remain undisturbed. An Overall Disturbance Boundary can also be found on the plans.
- h. Stream Disturbance (ARAP Requirement): None
- **i. Receiving Waters Information:** The receiving water for this site Cumberland River.



- **j. Stream Buffer information:** No stream buffers.
- **k. Outfall Information (Sediment Basin Requirement):**The site is up into one basin. All of the site infiltrates via proposed bioretentions.
- **l. Post Construction Coverage Requirements**: None
- **m. Discharge Information:** There will be no discharge associated with industrial activity other than construction storm water that originates on site as permitted.

Wetland Buffers: N/A

2. Outfall and Basin Information:

The site is one basin. An outfall is labeled as 2.47 acres. Most of the proposed site will infiltrate using bioretentions. Infiltration test have been performed on the site to have adequate infiltration rates.


3. Order of Construction Activities:

Infrastructure

n.

O.

- **a.** Install stabilized construction entrance.
- **b.** Prepare temporary parking and storage area.
- **c.** Construct the silt fences, straw bale barriers (revise as construction progresses).
- **d.** Clear, grub and grade the site.
- **e.** Install temporary sediment control (revise as construction progresses).
- **f.** Temporarily seed denuded areas.
- **g.** Prepare site for paving and install utilities.
- **h.** Install storm drainage and pave streets
- i. Complete final grading and install permanent seeding or sod.
- **j.** Remove all temporary erosion and sediment control devices (only if site is stabilized). The site is stabilized when all soil-disturbing activities are completed and a uniform perennial vegetative cover with a density of 70% of the cover for unpaved areas and areas not covered by permanent structures has been employed.



Note: The contractor shall be responsible for implementing, restoring, and/or revising the temporary sediment and erosion control measures (silt fences, straw bale barriers, temporary diversion dikes, etc.) as necessary during construction to help prevent soil erosion and storm water pollution

B. CONTROLS


1. Erosion and Sediment Controls

Contractor is responsible for maintenance and operation of all EPSC Controls for this project. Contractor to maintain all controls per EPSC recommendations or as needed to prevent silt from leaving the site.

- a. Stabilization Practices. The vegetation within the scope of the project site development will be removed with the exception of those trees to remain. The areas in which no disturbance shall be allowed are shown on the Grading and Erosion Control Plan. When deficient soil is encountered, soil undercutting will be required in those areas as recommended by the geotechnical report.
 - 1. Where the initiation of stabilization measures by the 14th day after the construction activity temporarily or permanently ceases is precluded by snow cover, stabilization measures shall be initiated as soon as practicable thereafter.
 - 2. Where construction activity will resume on a portion of the site within 15 days from when activities ceased, then stabilization measures do not have to be initiated on that portion of the site by the 14th day after construction activity temporarily ceased.

b. Structural Practices.


- 1. *Silt Fence*. Silt fences shall be placed and "constructed in accordance with the Erosion Control Plans, see attached sheet.
- 2. *Hay Bale Barriers*. Hay bale barriers shall be placed and constructed in accordance with the Erosion Control Plans, see attached sheet.
- 3. *Ditch Check Dams*. Ditch check dams shall be placed and constructed in accordance with the Erosion Control Plans, see attached sheet.



- 4. *Inlet Protection*. Inlet sediment barriers shall be installed at storm water inlets in accordance with the Erosion Control Plans, see attached sheet. These inlet protection devices shall be implemented as soon as the storm water inlets are constructed.
- 5. *Rock Outlet Protection*. Hand placed rip-rap pads shall be provided at discharge points in accordance with the Erosion Control Plans, see attached sheet. These riprap pads shall be placed as soon as practical.
- 6. *Construction Entrance*. Construction entrances should be placed and constructed in accordance with Erosion Control Plans. See attached sheet.
- 7. Sediment Basins. One sediment basin has been designed per the guidelines in the ST-1 to ST-5 section of the Tennessee Erosion & Sediment Control Handbook and shall be installed in accordance with the Erosion Control Plans, see attached sheet.

2. Storm Water Management

- a. Off-site runoff basically continues to flow in its pre-developed state via natural contours. Silt fences have been placed to accommodate runoff associated with a 5-year 24 hour storm event for the Nashville, TN area (approximately 4").
- **b.** Soil Stabilization will be accomplished by the use of seeding in the appropriate areas, as specified. Temporary seeding will be required in those areas that consist of disturbed soils that have remained dormant for periods of more than 15 days.
 - As a general rule, permanent seeding will be performed within 14 days after the final grade once an area has been established. If disturbed areas on-site are to remain dormant for periods greater than six months in duration, the contractor will apply permanent soil stabilization. An allowance in the time schedule will be made for snow cover during periods of construction downtime. Seeding will be performed by hydro-seeding, by hand, or by a mechanical broadcasting method
- c. The areas to be seeded will be uniform and will conform to the finished grade and cross Section shown in the plans for this project or as otherwise designated. Owner's representative will perform minor shaping of uneven




and rough areas outside the graded section as directed in order to provide for more effective erosion control and for ease of subsequent earth moving operations.


d. The seed bed (including cut slopes) will be loosened to a minimum depth of 3 inches before agricultural lime, fertilizer or seed is applied. The areas to be seeded will be cleared of stones larger than 2.5 inches in dimension, roots, and other debris.

3. Other Controls

- **a.** All contractors and subcontractor affiliated with the construction project shall abide by federal, state (Tennessee), and local (Davidson County) requirements for construction, waste disposal, sanitary sewer, and septic system regulations.
- b. Providing a construction entrance as detailed on the Erosion Control Plan shall minimize off-site vehicle tracking of sediments. No access for construction ingress or egress shall be allowed except for the construction entrance shown on the Erosion Control Plan.
- c. Temporary Parking and Storage. The temporary parking and storage areas shall be located as determined by developer's construction manager. The temporary parking and storage area shall also be used as the equipment maintenance area, equipment cleaning area, employee break area and area for locating portable facilities, office trailers and toilet facilities.
- **d.** *Dust Control.* Dust control on the site shall be minimized by sprinkling water on dry area of the site. The use of motor oils and other petroleum based or toxic liquids for dust suppression operations are prohibited.
- e. Construction Waste. All construction waste and trash (paper, plastic, wood, scrap metals, rubber, etc.) shall be collected and stored in containers with lids or covers that can be placed over the container prior to rainfall. This waste shall be disposed of according to state and local solid waste management regulations.
- **f.** *Hazardous Waste.* All hazardous waste (paints, acids for cleaning masonry surfaces, cleaning solvents, concrete curing compounds and additives, etc.) shall be disposed of according to local, state and federal regulations.



- **g.** *Sanitary Waste.* Sanitary waste that is generated on the site shall be disposed of in accordance with local and state regulations.
- **h.** *Concrete Truck Waste*. Excess concrete and wash water shall be disposed of in a manner that prevents contact between these materials and storm water that is discharged from the site.
- i. Vehicle and Equipment Cleaning. Wash water generated from vehicle and equipment cleaning shall be disposed of in a manner that prevents contact between these materials land storm water that is discharged from the site.



C. MAINTENANCE

1. Maintenance Requirements:


All measures stated in this Storm Water Pollution Prevention Plan and on the Erosion Control Plans for the prevention of storm water pollution and erosion control shall be maintained in fully functional condition until the final stabilization of the site. All erosion and sedimentation control measures shall be cleaned and repaired in accordance with the following, see attached sheets for construction details. Certain features as specified below to remove silt at 50% design capacity.

- **a.** Erosion Eels shall be fixed or replaced if they show signs of undermining or deterioration.
- **b.** All seeded areas shall be checked regularly to see that a good stand of grass is maintained. Areas should be reseeded and fertilized as needed to provide a good stand of grass for erosion control.
- c. Silt fences shall be repaired to their original conditions if damaged. Sediment shall be removed from the silt fences when it reaches one-third to one-half the height of the silt fence.
- **d.** The construction entrances shall be maintained in a condition, which will prevent tracking or flow of mud onto public rights-of-way. This may require periodic top dressing as conditions demand.
- **e.** The temporary parking and storage area shall be kept in good condition, suitable for parking and storage. This may require periodic top dressing as conditions demand.

The project supervisor/contractor may delegate an individual and/or consultant to sign EPSC Inspections Reports. For satisfying signatory requirements for EPSC Inspection Reports, the project supervisor/contractor and newly authorized individual accepting responsibility must submit written authorization to the local TDEC EFO.

2. Maintenance Practices

a. All controls will be maintained in good and effective operating order. Necessary repairs or maintenance will be accomplished before the next storm event and in no case more than 7 days after the need is identified. In




a case where the activity is deemed impracticable, any such conditions will be documented

- **b.** All controls will be maintained in accordance with standard drawings and good engineering practices.
- **c.** Sediment will be removed from sediment traps, silt fence, sediment basins, and other controls when the design capacity has been reduced by 50%.
- **d.** Check dams will be inspected for stability. Sediment will be removed when depth reaches one-half (½) the height of the dam.
- e. Litter, construction debris, and construction chemicals exposed to stormwater will be picked up and removed from stormwater exposure prior to anticipated storm events or before being carried off of the site by wind, or otherwise prevented from becoming a pollutant source for stormwater discharges. After use, materials used for erosion control will be removed.
- **f.** All seeded areas will be checked for bare spots, erosion washouts, and vigorous growth free of significant weed infestations.

The project supervisor or their designee and the contractor's site superintendent are responsible for inspections. Maintenance and repair activities are the responsibility of the contractor. The project supervisor or their designee will complete the inspection reports and distribute copies per the contract

D. MATERIAL MANAGEMENT

- 1. Petroleum Products: All on-site vehicles shall be monitored for leaks and receive regular preventative maintenance to reduce the chance of leakage. Petroleum products (oils, gasoline, lubricates, asphalt substances, etc.) shall be stored in tightly sealed containers which are clearly labeled. Any asphalt substances used on-site will be applied according to the manufacturer's recommendations.
- 2. *Paints*: All containers shall be tightly sealed and stored when not required for use. Excess paint shall not be discharged to the storm sewer system but will properly disposed of according to manufacturer's instructions or state and local requirements.
- 3. *Fertilizers*: Fertilizers used shall be applied only in the minimum amounts recommended by the manufacturer. Once applied, fertilizer shall be worked into the soil (4 to 6 inches) to limit exposure to storm water. Fertilizers shall be stored in a covered area.
- 4. *Hazardous Products*: Products shall be kept in original containers unless they are not resealable. Original labels and material safety data shall be retained (the



labels contain important product information). If surplus products must be disposed of, local, state and federal requirement shall be followed.


E. SPILL CONTROL PRACTICES

- 1. Materials shall be tightly sealed in containers that are clearly labeled and shall be neatly and securely stacked.
- 2. Materials and equipment necessary for spill cleanups shall be kept in the material storage area on-site.
- 3. All spills shall be cleaned up immediately after discovery.
- 4. The spill area shall be kept well ventilated and personnel shall wear appropriate protective clothing to prevent injury from contact with a hazardous substance.
- 5. Spills of toxic hazardous materials shall be reported to the appropriate local, state, and federal government agencies as soon as possible, regardless of the size.
- 6. Contaminated materials shall be disposed of according to local, state, and federal requirements.
- 7. One person shall be selected to be the spill prevention and cleanup coordinator.
- 8. The designated field supervisor will contact the appropriate authorities for notification of a spill related incident. The following list are the authorities as related to this project:

EGH Land Development Inc.	(865)310-0896
Tennessee Department of Environment and Conservation	(615) 532-0625
National Response Center	800-424-8802
Tennessee Emergency Management Agency Non-emergencies	800-262-3300 800-262-3400

Spill of toxic, hazardous, or petroleum-based materials shall be reported immediately to the DPC&E and the local Fire Department.

The Developer will maintain a map outlining the route to the hospital in case of a spill related injury. This map will be posted at each on-site office trailer. A first aid kit will also



be maintained at the office trailer located on the project site. The Developer will be responsible for ensuring that the kit is complete at all times.

The Developer shall follow the reporting guidelines stated in the state guidelines, if the spill consists of a hazardous or oily substance. Reporting will be in accordance to the provisions stated under 40 CFR Parts 110, 117 and 302.


F. GOOD HOUSEKEEPING

- 1. The following good housekeeping practices shall be followed on-site during the construction project.
 - **a.** Neat and orderly storage of any chemicals, fertilizers, fuels, etc., that are being stored on the site.
 - **b.** Regular garbage, rubbish, construction waste and sanitary waste disposal.
 - **c.** Prompt cleanup of any spills that have occurred.
 - **d.** Cleanup of sediment that has been deposited off of the site by vehicle tracking, wind, and storm water.

G. INSPECTIONS


1. Qualified personnel (provided by the contractor) shall inspect all erosion, sedimentation and storm water pollution devices stated in this Storm Water Pollution Prevention Plan and on the Erosion Control Plans at least twice every seven calendar days. Disturbed areas and areas used for material storage that are exposed to precipitation shall be inspected for evidence of, or the potential for, pollutants entering the drainage systems. Erosion and sediment control measures identified in the Storm Water Pollution Prevention Plan and the Erosion Control Plans shall be observed to ensure that they are operating correctly. Discharge locations shall be inspected to ascertain whether the erosion and sedimentation control measures are effective in preventing significant impacts to receiving waters.

Based on the results of the inspections, the erosion and sedimentation control measures shall be revised or modified as appropriate, but in no case shall it take more than seven calendar days following the inspection to revise or modify the erosion and sediment control measures.



2. Inspection practices

- **a.** Inspectors must have successfully completed the TDEC Fundamentals of Erosion and Sediment Control Course (TDEC Level I) and maintain the certification. A copy of the inspector's certification should be kept on site.
- **b.** Inspections will be conducted at least twice every calendar week and at least 72 hours apart.
- **c.** The frequency of EPSC inspections may be reduced to once a month (i.e. extreme drought conditions, frozen ground, etc.) With written notification to the local environmental field office and subsequent tdec approval. Written notification must include the intent to change frequency and justification.
- **d.** All disturbed areas of the site that have not been finally stabilized, areas used for material storage that are exposed to precipitation, structural control measures, and locations where vehicles enter or exit the site, and each outfall will be inspected.
- **e.** The inspector will oversee the requirements of other construction-related Water Quality Permits (i.e. TDEC ARAP, US COE and TVA Section 26A permits) for construction activities around waters of the state.
- **f.** The SWPPP will be revised as necessary based on the results of the inspection. Revision(s) will be recorded within 7 days of the inspection. Revision(s) will be implemented within 14 days of the inspection.
- g. The inspector shall conduct pre-construction inspections to verify areas that are not to be disturbed have been marked in the SWPPP and in the field before land disturbance activities begin and initial measures have been installed. (10 "inspector")
- **h.** Inspections will be documented on the Construction Stormwater Inspection certification form provided in appendix c of the CGP and include the scope of the inspection, name(s), title and TN EPSC Certification Number of personnel making the inspection, the date(s) of the inspection, current approximate disturbed acreage at time of inspection, checklist (NOC, SWPPP, rain gauge, site contact information, etc.) And major observations relating to the implementation of the SWPPP.



H. NON-STORM WATER DISCHARGES

- 1. Anticipated non-storm water discharges on the construction site may include the following:
 - **a.** Waterline flushing from the newly installed waterlines. Silt fences shall be used to collect sediment from water that is flushed from new waterlines.
 - **b.** *Discharge form fire fighting activities.* Any materials from fire fighting activities that may pollute the storm water shall be disposed of in a proper manner.
 - **c.** *Water Discharge from dust control.* Silt fences shall be used to collect sediment from discharge waters associated with dust control.

I. APPROVED STATE OR LOCAL PLANS

1. To the best knowledge of all parties involved with implementation of this Storm Water Pollution Prevention Plan, all measures and consideration specified in this plan meet the requirements of the Tennessee Department of Environment & Conservation NPDES permit TNR10-0000 and Davidson County.


This Plan was prepared in accordance with the Tennessee Dept. of Environment& Conservation NPDES Permit No. TNR10-0000 and the EPA Storm Water Management for Construction Activities.

J. SIGNATURE REQUIREMENTS

1. All reports and certifications shall be signed in accordance with part IV.B of the NPDES Permit TNR10-0000.

K. <u>Tennessee Dept. of Env. & Conservation NPDES STORM WATER PERMIT TNR10-0000</u>

1. The Tennessee Dept. of Environment & Conservation NPDES Storm Water Permit TNR10-0000, Appendix F, is considered part of this Storm Water Pollution Prevention Plan and shall be used as a reference and a guide to insure that all requirements, conditions, limitations and responsibilities are met.



L. CONTRACTOR ASSIGNMENT

- 1. This plan will be modified to include the assignment of contractors and subcontractors to specific measures that are outlined herein.
- 2. All contractors and subcontractors will be required to sign a copy of the following certification statement before conducting any professional service at the site identified in this plan:

"I certify under penalty of law that I understand the terms and conditions of the general National Pollution Discharge Elimination System (NPDES) permit that authorizes the storm water discharges associated with industrial activity from the construction site as part of this certification."

The preceding contractor / subcontractor certification must include the name and title of the person providing the signature; the name; address and telephone numbers of the contracting firm; the address; (or other identifying description) of the site; and the date the certification is made. Any signature affixed to this plan, or related documents, must be accompanied by the proper certification. The preceding contractor / subcontractor certification is part of permit number TNR10-0000, and is included as a part of this Storm Water Pollution Prevention Plan to serve as record only.


M. SIGNATORY REQUIREMENTS

The Signatory Requirements for all documents related to the permit number TNR10-0000 are as follows:

All Notices of Intent, Storm Water Pollution Prevention Plans, certifications or information either submitted to the Tennessee Dept. of Environment & Conservation or the operator of a large or medium municipal separate storm sewer system, or that this permit requires to be maintained by the permittee, shall be signed in accordance with the following:

Identity of signatories of operation permits applications. The person who signs the application for an operation permit shall be:

- 1. *Corporations*. In the case of a corporation, a responsible corporate officer, which is one of the following:
 - a. A president, secretary, treasurer, or vice-president of the corporation in charge of a principal business function, or any other person who performs similar policy or decision-making functions for the corporation; or




- b. The manager or one or more manufacturing, production, or operating facilities employing more than 250 persons or having gross annual sales or expenditures exceeding \$25 million (in second quarter 1980 dollars), if authority to sign documents has been assigned or delegated to the management in accordance with corporate procedures.
- 2. Partnerships. In the case of a sole partnership, a general partner.
- 3. Sole proprietorships. In the case of a sole proprietorship, the proprietor.
- 4. *Public Facilities*. In the case of a municipal, state, or other public facility, by either the principal executive officer, or the ranking elected official. A principal executive officer of a Federal Agency includes:
 - a. The chief executive officer of the agency; or
 - b. A senior executive officer having responsibility for the overall operations of a principal geographic unit of the agency.
- 5. Storm water discharge associated with industrial activity from construction activity. In the case of a storm water discharge associated with industrial activity from construction, either the owner of the site or general contractor.

The person who signs the NPDES reports shall be the same, except that in the case of a corporation, or a public body, monitoring reports required under the terms of the permit may be submitted by the person who is responsible for the overall operation of the facility from which the discharge originated. The preceding signatory requirements are a part of permit number TNR10-000, and are included as part of this Storm Water Pollution Prevention Plan to serve as record only.

N. **AUTHORIZATION**

All reports required by the permit and other information requested by the Director of the Tennessee Dept. of Environment & Conservation shall be signed by a person described above or by a duly authorized representative of that person. A person is a duly authorized representative only if:

1. The authorization is made in writing by a person described above and submitted to the Director;



- 2. The authorization specifies either an individual or a person having responsibility for the overall operation on the regulated facility or activity, such as the position of plant manager, operator of a well or well field, superintendent, or position or equivalent responsibility, or position or equivalent responsibility for environmental matters for the company. (A duly authorized representative may thus be either a named individual or any individual occupying a named position); and
- 3. Changes to Authorization. If an authorization under this part is no longer accurate because a different individual or position has responsibility for the overall operation of the facility, a new authorization satisfying the above requirement must be submitted to the Director prior to or together with any reports, information, or applications to be signed by an authorized representative.


The preceding authorization requirements are a part of permit number TNR10-0000, and are included as a part of this Storm Water Pollution Prevention Plan to serve as a record only.

O. SIGNATURE CERTIFICATION

1. *Certification*. Any person signing documents shall make the following certification:

"I certify under penalty of law that this document and all attachments were prepared under my direction or supervision in accordance with a system designed to assure that qualified personnel properly gathered and evaluated the information submitted. Based on my inquiry of the person or persons who manage the systems, or those persons directly responsible for gathering the information, the information submitted is, to the best of my knowledge and belief, true, accurate, and complete. I am aware that there are significant penalties for submitting false information, including the possibility of fine and imprisonment for violations."

The preceding signature certification is a part of permit number TNR10-0000, and is included as part of this Storm Water Pollution Prevention Plan to serve as record only. Any signature affixed to this plan or related documents must be accompanied by the proper certification.




P. **NOTICE OF TERMINATION**

1. After final stabilization at the construction site, the contractor shall submit a Notice of Termination to the Department. This notice shall include the name of the owner that was issued the permit, and the general permit number. This notice shall also be accompanied by the following certification:

"I certify under penalty of law that disturbed soils at the identified facility have been finally stabilized and temporary erosion and sediment control measures have been removed or will be removed at an appropriate time, or that all storm water discharges associated with construction activities from the identified site that are authorized by a NPDES general permit have otherwise been eliminated. I understand that by submitting this Notice of Termination, that I am no longer authorized to discharge storm water associated with industrial activity by the general permit, and that discharging pollutants form storm water associated with industrial activity to waters of the State is unlawful under the Clean Water Act where the discharge is not authorized by a NPDES permit."

The preceding Notice of Termination certification is a part of permit number TNR10-0000 and is included as a part of this Storm Water Pollution Prevention Plan to serve as record only. Any signature affixed to this plan or related documents must be accompanied by the proper certification.



STORM WATER POLLUTION PREVENTION PLAN

REPRESENTATIVE OF OWNER/DEVELOPER

I certify under penalty of law that this document and all attachments were prepared under my direction or supervision in accordance with a system designed to assure that qualified personnel properly gathered and evaluated the information submitted. Based on my inquiry of the person or persons who manage the system, or those persons directly responsible for gathering the information, the information submitted is, to the best of my knowledge and belief, true, accurate, and complete. I am aware that there are significant penalties for submitting false information, including the possibility of fine and imprisonment for knowing violations.

Sign

 $\frac{\text{MATI WHITE}}{\text{Print}} \qquad \frac{11/23/21}{\text{Date}}$

CONTRACTOR'S CERTIFICATION

I certify under penalty of law that I have reviewed this document, any attachments, and the SWPPP referenced above. Based on my inquiry of the construction site owner/developer identified above, and/or my inquiry of the person directly responsible for assembling the Notice of Intent. I believe the information submitted is accurate. I am aware that this NOI, if approved, makes the above described construction activity subject to NPDES permit number TNR100000, and that certain of my activities on-site are thereby regulated. I am aware that there are significant penalties, including the possibility of fine and imprisonment for knowing violations, and for failure to comply with these permit requirements.

MATT WHITE 11/23/21
Print Date

Unless specified otherwise the DEVELOPER / CONTRACTOR is responsible for:

- Temporary and permanent stabilization. 1.
- Stabilized construction entrance, fences, dikes, and silt collection areas. 2.

Erosion Control and Grading Notes

- 1. Expose as small an area of soil as possible on the site for no more than 15 days. Keep dust within tolerable limits by sprinkling or other acceptable means.
- 2. All cut/fill areas to have a minimum of 6" of topsoil cover. Areas dressed with topsoil shall receive 12 lbs. per 1000 sq. ft. of 10-10-10 fertilizer (unless otherwise specified in written specifications), 5 lbs. or more of Kentucky 31 fescue seed per 1000 sq. ft., and a straw mulch cover of 70%-80% coverage (approximately 125 lbs. per 1000 sq. ft.), unless otherwise noted within written
- 3. Erosion control barrier is called out on plans and is to comply with the Metropolitan stormwater management manual.
- 4. Disturbed areas are to be graded to drain as indicated in the plan to sediment barriers during and upon the completion of construction.
- 5. The contractor shall be responsible for the verification and the location of any existing utilities. It shall be the responsibility of the contractor to avoid damage to all existing utilities during construction. If damage does occur to any such installation, full repair will be accomplished as per the current specification governing such work.
- 6. Any access routes to the site shall be based with crushed stone, ASTM #1 stone, 100' long and at least 6" thick.
- 7. The placing and spreading of any fill material is to be started at the lowest point and brought up in horizontal layers of 8" thickness (or as directed by the soils investigative report). Said fill material is to be free of sod, roots, frozen soils, or any other decomposable material. Said fill is to be compacted to a minimum of 95% standard proctor, or as otherwise specified by the soils report or written specifications.
- 8. The contractor shall notify the Metro Davidson County department of Public Works construction compliance division, three days prior to beginning the work.
- 9. The contractor shall locate and stake the layout of the site in the field for inspection by the engineer. The contractor shall check the grades and final dimensions on the ground, and report any discrepancies to the engineer immediately for a decision.
- 10. Surplus excavation of topsoil shall be placed on the site as approved by the owner for the purpose
- 11. The contractor shall furnish and install all necessary temporary works for the protection of the public and employees, including warning signs and lights.
- 12. The contractor shall be responsible for any damage done to the premises or adjacent premises or injuries to the public during the construction caused by himself, his sub-contractors, or the carelessness of any of his employees.
- 13. All work is to be completed with compliance to the rules and regulations set forth by Metro Water Services. The contractor shall give all necessary notice, obtain all permits, and pay fees required for the completion of his portion of the work. He shall also comply with all city, county and state laws and ordinance or regulations relating to portions of work which he is to perform.
- 14. All erosion control measures shall remain in place until site is stabilized & construction is complete.
- 15. Contractor to provide an area for concrete wash down and equipment fueling in accordance with metro CP-10 and CP-13, respectively. Contractor to coordinate exact location with NPDES department during the pre-construction meeting. Grading permittee to include bmp's designed to control site wastes such as discarded building materials, chemicals, litter and sanitary wastes that may cause adverse impacts to water quality. The location of and/or notes referring to said bmp's shall be shown on the EPSC plan.
- 16. The buffer along waterways will be an area where the surface is left in a natural state, and is not disturbed by construction activity. This is in accordance with the Stormwater Management Manual Volume 1 - Regulations.

Public Works Notes

- 1. All work within the public right of way requires an excavation permit from the department of public
- 2. Proof-rolling of all street subgrades is required in the presence of the public works inspector. Inspection of the binder course is required prior to final paving in the presence of the public works inspector. These requests are to be made 24 hours in advance.
- 3. Stop signs are to be 30 inch by 30 inch.
- 4. Street signs to have six inch white letters on a nine inch green aluminum blade, high intensity
- 5. All pavement marking are to be thermoplastic.

Landscape Notes

- The landscape contractor shall coordinate all construction with the appropriate utility company and shall be responsible for and damage to utilities. the landscape contractor shall verify the exact location of all utilities and take precautions to prevent damage to the utilities.
- All planting and mulch beds shall be sprayed with round-up (contractor's option) prior to the installation of mulch.
- Plant materials and stumps indicated for removal shall be removed and disposed off-site by the contractor. Backfill holes with topsoil free of roots and rocks.
- The landscape contractor shall be responsible for the fine grading of all planting areas.
- 5. All planting areas shall be fertilized with 12#/1000 s.f. of 10-10-10 fertilizer.
- 6. All planting beds shall have a minimum of 3" depth of shredded hardwood bark mulch.
- The landscape contractor shall verify all material quantities. In the event of a discrepancy, the quantities shown on the plan will take precedence.
- The landscape contractor shall provide the owner with written instructions on the proper care of all specified plant materials prior to final payment.
- Existing trees to remain shall be protected from construction damage. Selectively prune dead
- 10. All disturbed areas shall be planted with turf as indicated on the materials schedule.
- 11. All deciduous trees, existing and proposed shall be pruned to provide 4' minimum clear trunk
- 12. The landscape contractor shall provide a one year warranty on all plant materials and replace any dead or dying material within that time period.
- 13. No plant materials should be substituted without authorization by Dale & Associates. Plant sizes shown are minimums required by the local municipality and materials shown have been selected specifically for this project.
- 14. All wire baskets shall be completely removed and disposed of, burlap should be removed or punctured in at least 5 places. Remove all twine from burlapped materials.
- 15. Guying is not allowed unless required by municipality or site conditions. The landscape contractor shall remove wires after a one year period.
- 16. No canopy tree shall be located within 15' of an overhead utility. No tree shall be located within a public utility easement. Locating plant materials within a drainage easement is acceptable, but only if installed as not to disturb existing drainage flow. In such instances, the materials shall be located no closer than 5' from the centerline of drainage.
- Lighting plan to be coordinated with proposed planting plan. no light poles to be located in tree islands. See lighting plan for proposed light locations.

MWS Standard Private Utility Plan Notes

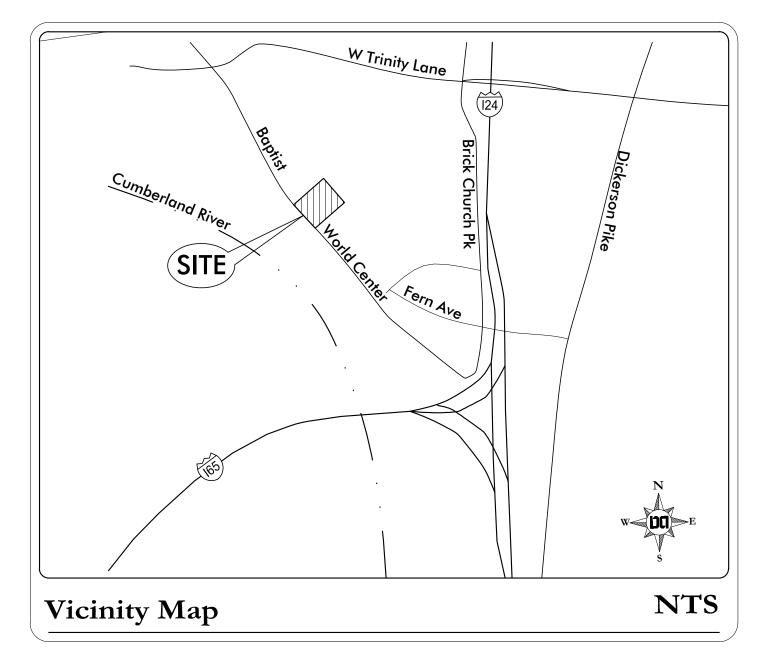
- All water and sewer construction shall be in accordance with specifications and standard details of the Metro Water Services.
- 2. All connections to existing manholes shall be by coring and resilient connector method.
- 3. Vertical Double Check Valve Assemblies, that are located in interior rooms, can only be used for fire services.
- 4. All water meters shall be a minimum of 24" not to exceed a maximum of 28" below
- 5. Irrigation line shall be copper from the meter to the backflow preventer.
- 6. The minimum fees outlined in the capacity letter must be paid before commercial construction plans can be reviewed.
- 7. All sewer services shall be minimum 6 inches in diameter, from connection at the main until the fires clean out assembly.
- 8. Backflow device to remain accessible at all times.
- 9. Plan size shall be 24" x 36" and shall show contours around meter boxes.
- 10. Any unused existing water meters must be cut and capped at the public main.
- 11. All lead or galvanized water service lines encountered with the project shall be reinstated with copper of like size from the water main to the meter box.
- 12. Domestic and irrigation water meters and associated appurtenances shall be placed in or under a paved or improved surface other than the portion of the service located within the right of way.
- 13. Sanitary sewer taps shall be placed at the lowest adjacent sewer main elevation for each premises and shall not be located in or under a paved or improved surface other than the portion within the right of way.

Site Plans

1311-1319 Baptist World Center

Multi-Family Development

Parcels 99, 100 & 103 on Tax Map 71-14 Parcels 1E00100CO, 1E00200CO, 1E00200CO, 1E90000CO, 1F00100CO, 1F00200CO & 1F90000CO on Tax Map 71-14 Nashville, Davidson County, Tennessee

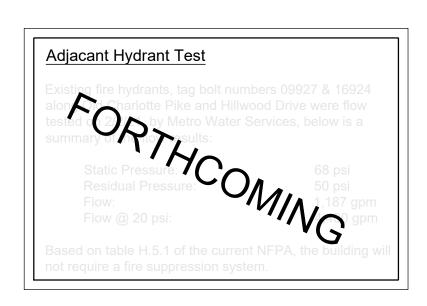


SHEET SCHEDULE

C0.0	Cover Sheet
C1.0	Overall Site Layout Plan
C2.0	Site Demo & Initial Erosion Control Plan
C3.0	Intermediate Erosion Control Plan
C4.0	Site Grading & Drainage Plan
C5.0	Site Utility Plan
L1.0	Landscape Plan

SPECIFIC PLAN DEVE	OPMENT SUMMARY		
PROPOSED USE	Multifamily (15 Units)		
PROPERTY ZONING MUN-A & MUN-A NS	OVERLAY(s) N/A SURROUNDING ZONING RS5 & IWD		
USE CHARTS:	PERMITTED		
SITE CRITERIA			
SUBDIVISION PLAT	Not Applicable		
MINIMUM LOT SIZE	Not Applicable (as shown herein)		
MINIMOM LOT SIZE	Not Applicable (as shown herein)		
Floor Area Ratio	0.60 MAX / 0.59 Proposed		
ISR - Adjustments / Slopes over 15%	0.80 MAX / 0.34 Proposed		
STREET SETBACKS:	Build to 0-15'		
SIDE YARD	5' From Property Line		
REAR YARD	20' From Property Line		
HEIGHT STANDARDS	3 Stories In 45 Feet / 4 Stories in 60 Feet at Stepback		
DISTANCE TO NEAREST EXISTING RAMP (MINIA DISTANCE TO INTERSECTION	110' Northwest along Baptist World Center 775' Northwest to Lock Road		
	MINOR STREET 185' ARTERIAL STREET O' COLLECTOR 250' CONTROLLED ACCESS RAMP		
REQUIRED PARKING BASED ON USES	37 Stalls (2.5 Stalls per Unit)		
PROPOSED PARKING	37 Stalls (30 Garage & 7 Offstreet)		
SPACE SIZES, AISLE WIDTHS, ANGLE DATA	(30) 9' x 20' Garage & (7) 8.5' x 18' Offstreet (90	°)	
REQUIRED LOADING BASED ON USES	N/A		
SURFACING OVER 5 SPACES 1,750 SQ. FT.	Provided		
QUEUING LANES	Provided		
OVER 10 SPACES 20' QUEUING AT EXIT	Provided		
NUMBER OF COMPACT SPACES / %	None		
NUMBER OF ACCESSIBLE SPACES	N/A Public Sidoually Proposed along Partiet World C		
SIDEWALKS REQUIRED	Public Sidewalks Proposed along Baptist World Co	enter	
LANDSCAPING STANDARDS - C	HAPTER 17.24		
REQUIRED BUFFERYARDS	"B" Buffers - South, East & West / "C" Buffer - No	th	
BUFFERYARD ADJUSTMENT	Modified to reduce by 50% per 17.24.240 (E)		
PERIMETER LANDSCAPING	Provided		
STANDARD FOR 4 OR MORE LANES	N/A		
SIDE LINES ADJACTENT TO PARKING AREAS 5'	MINIMUM WITH TREES-2.5' WITH TREE ISLANDS Provided		
INTERIOR LANDSCAPING MINIMUM 8% AREA	Provided	-	
OPAQUE FENCE ADJACENT TO RESIDENTIAL F	ARKING AREA Provided		
SCREENING AROUND DUMPSTERS (NO CHAIR			
TREE DENSITY	See Landscape Compliance	o Dio	

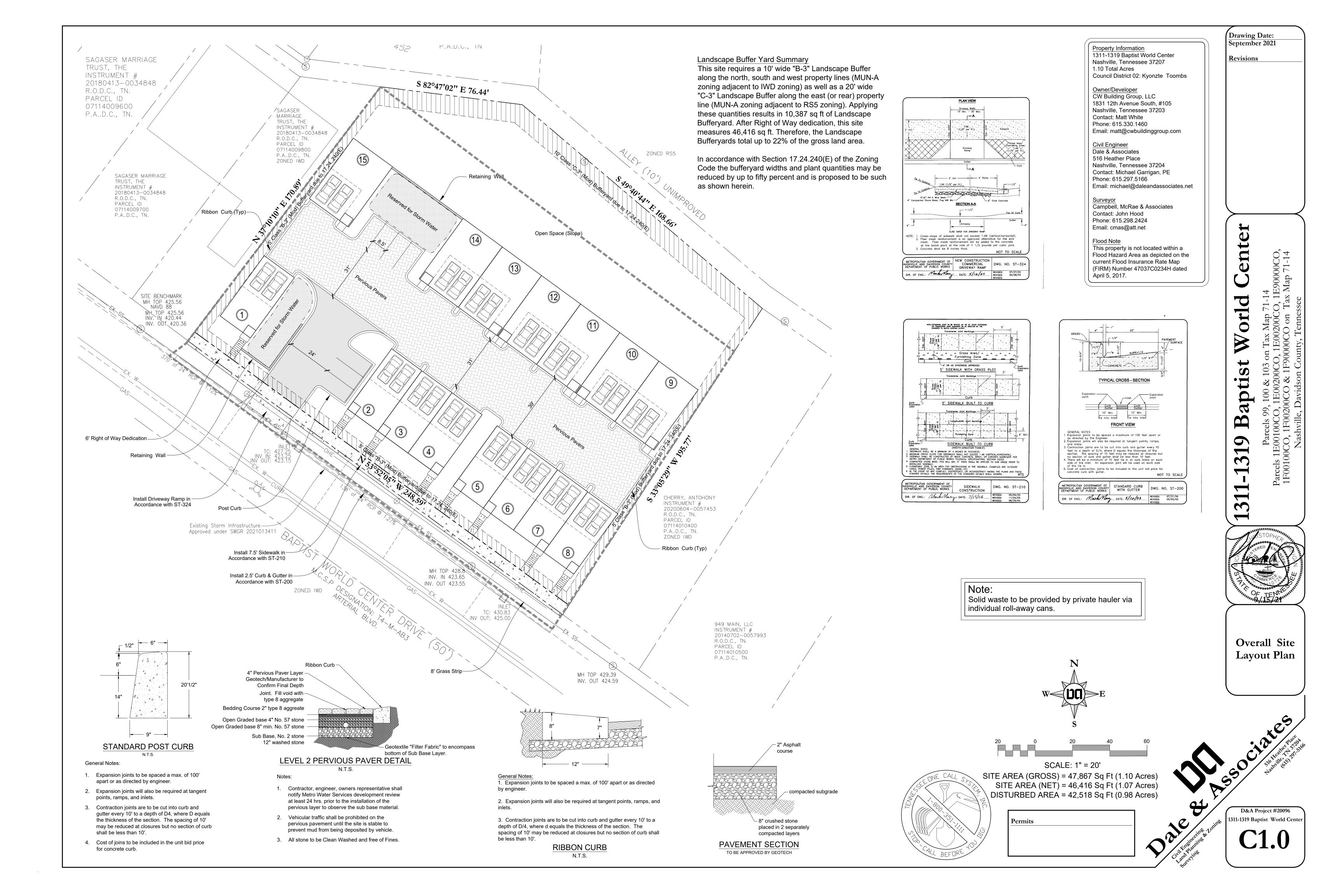
Property Information 1311-1319 Baptist World Center Nashville, Tennessee 37207 1.10 Total Acres Council District 02: Kyonzte Toombs Owner/Developer CW Building Group, LLC 1831 12th Avenue South, #105 Nashville, Tennessee 37203 Contact: Matt White Phone: 615.330.1460 Email: matt@cwbuildinggroup.com Civil Engineer Dale & Associates 516 Heather Place Nashville, Tennessee 37204 Contact: Michael Garrigan, PE Phone: 615.297.5166 Email: michael@daleandassociates.net Campbell, McRae & Associates Contact: John Hood Phone: 615.298.2424 Email: cmas@att.net This property is not located within a Flood Hazard Area as depicted on the current Flood Insurance Rate Map (FIRM) Number 47037C0234H dated April 5, 2017.

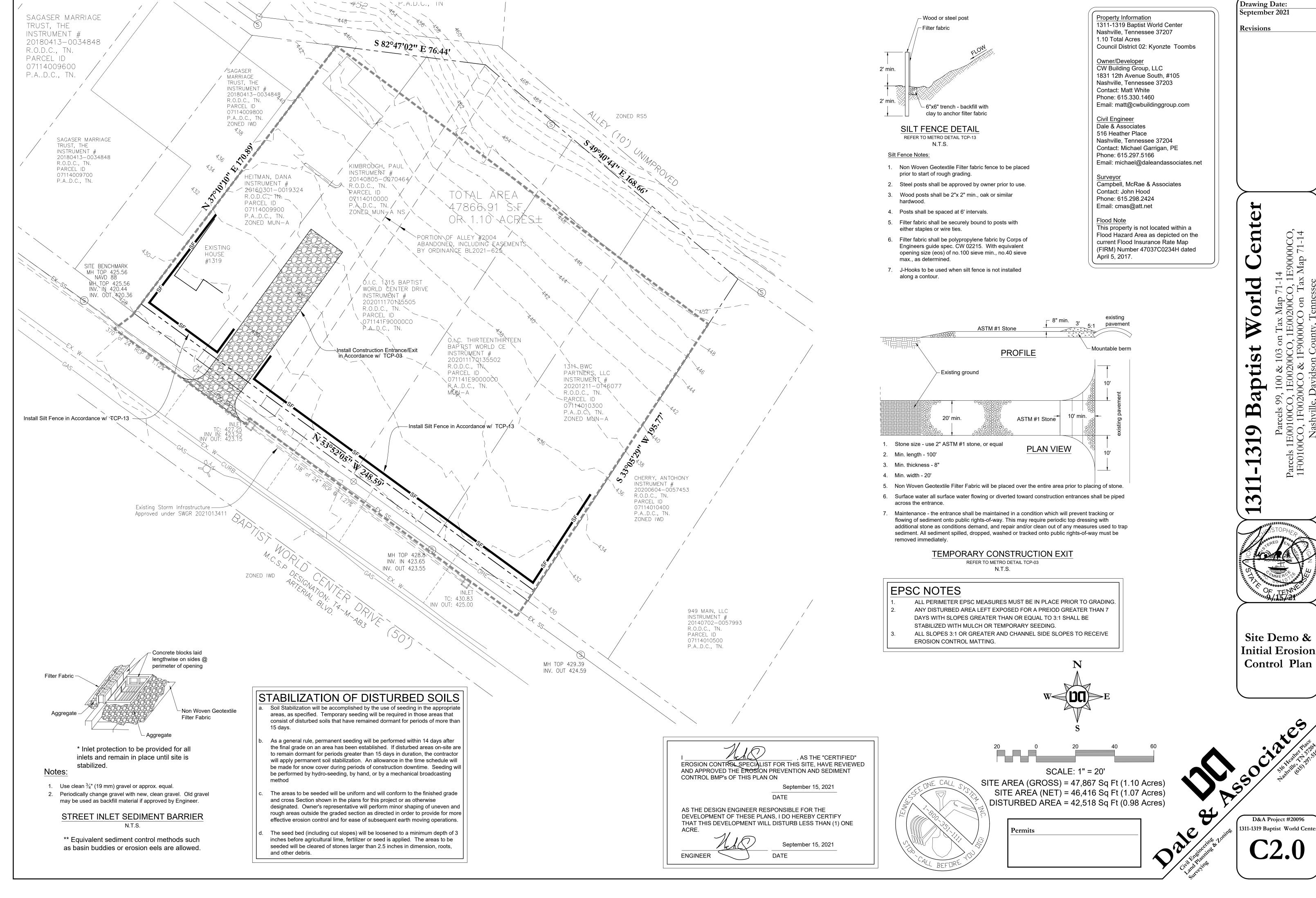




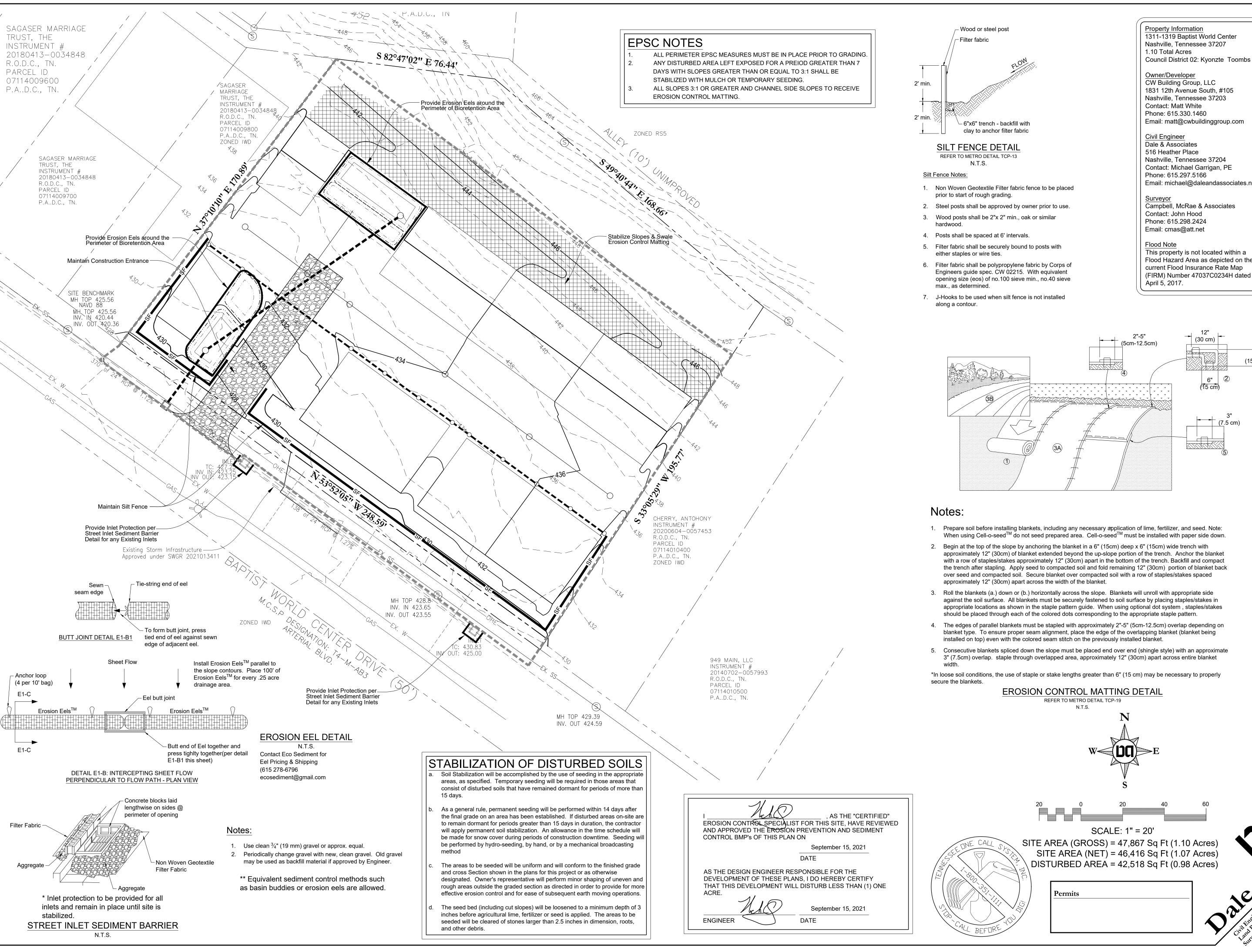
Permits

D&A Project #20096





Site Demo & Control Plan



Drawing Date: September 2021

Revisions

U

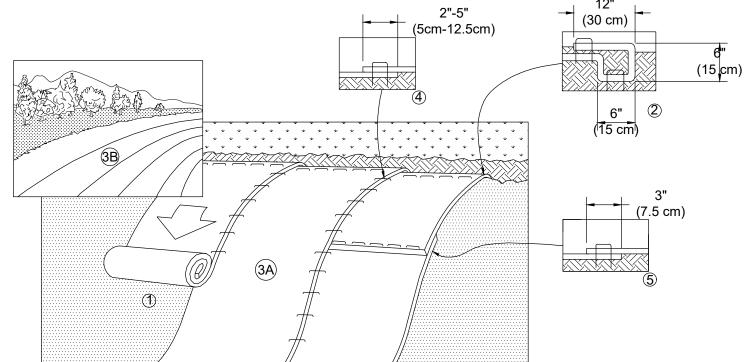
Owner/Developer CW Building Group, LLC 1831 12th Avenue South. #105 Nashville, Tennessee 37203 Contact: Matt White Phone: 615.330.1460 Email: matt@cwbuildinggroup.com

Dale & Associates 516 Heather Place Nashville, Tennessee 37204 Contact: Michael Garrigan, PE Phone: 615.297.5166 Email: michael@daleandassociates.net

Campbell, McRae & Associates Contact: John Hood Phone: 615.298.2424 Email: cmas@att.net

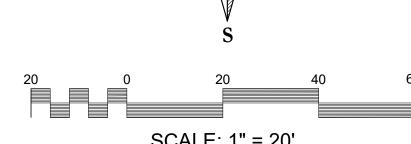
Flood Note This property is not located within a Flood Hazard Area as depicted on the current Flood Insurance Rate Map April 5, 2017.

(FIRM) Number 47037C0234H dated



- 1. Prepare soil before installing blankets, including any necessary application of lime, fertilizer, and seed. Note: When using Cell-o-seedTM do not seed prepared area. Cell-o-seedTM must be installed with paper side down.
- 2. Begin at the top of the slope by anchoring the blanket in a 6" (15cm) deep x 6" (15cm) wide trench with approximately 12" (30cm) of blanket extended beyond the up-slope portion of the trench. Anchor the blanket with a row of staples/stakes approximately 12" (30cm) apart in the bottom of the trench. Backfill and compact the trench after stapling. Apply seed to compacted soil and fold remaining 12" (30cm) portion of blanket back over seed and compacted soil. Secure blanket over compacted soil with a row of staples/stakes spaced
- 3. Roll the blankets (a.) down or (b.) horizontally across the slope. Blankets will unroll with appropriate side against the soil surface. All blankets must be securely fastened to soil surface by placing staples/stakes in appropriate locations as shown in the staple pattern guide. When using optional dot system, staples/stakes should be placed through each of the colored dots corresponding to the appropriate staple pattern.
- 4. The edges of parallel blankets must be stapled with approximately 2"-5" (5cm-12.5cm) overlap depending on blanket type. To ensure proper seam alignment, place the edge of the overlapping blanket (blanket being
- Consecutive blankets spliced down the slope must be placed end over end (shingle style) with an approximate 3" (7.5cm) overlap. staple through overlapped area, approximately 12" (30cm) apart across entire blanket

*In loose soil conditions, the use of staple or stake lengths greater than 6" (15 cm) may be necessary to properly



SITE AREA (GROSS) = 47,867 Sq Ft (1.10 Acres) SITE AREA (NET) = 46,416 Sq Ft (1.07 Acres) DISTURBED AREA = 42,518 Sq Ft (0.98 Acres)

D&A Project #20096

3

Intermediate **Erosion** Control Plan

